SFY 2021 Annual Listing of Obligated Projects

July 2020 - June 2021



TABLE OF CONTENTS

INTRODUCTION	4
SUMMARY OF TOTAL OBLIGATIONS	5
LPA OBLIGATED PROJECT SUMMARY	
County Funding Breakdown	6
Funding Type Breakdown	
Project Type Breakdown	8
LPA PROJECT PROFILES	9
ELKHART COUNTY	
KOSCIUSKO COUNTY	
MARSHALL COUNTY	
ST. JOSEPH COUNTY	47
APPENDICES	58

INTRODUCTION

The Michiana Area Council of Governments (MACOG) is the regional planning agency responsible for transportation planning in Elkhart, Kosciusko, Marshall, and St. Joseph Counties in Indiana. MACOG is the designated Metropolitan Planning Organization (MPO) for St. Joseph and Elkhart Counties, and serves as the Rural Planning Organization (RPO) for Kosciusko and Marshall Counties.

As the designated MPO for the region, Federal law requires MACOG to prepare a Transportation Improvement Program (TIP) to indicate how the Metropolitan Transportation Plan (MTP) will be implemented. The TIP identifies projects programmed regionally for federal funding under several programs including Surface Transportation Block Grant Program (STBG), Highway Safety Improvement Program (HSIP), Congestion Mitigation Air Quality (CMAQ), Federal Transit Administration Section 5307, 5309, 5310 and 5339 Programs, and other federal transportation programs.

MPOs are required under the authorized transportation bill, Fixing America's Surface Transportation (FAST) Act, to publish an annual listing of projects, for which funds have been obligated, in the preceding year as a record of project delivery and a progress report for public information and disclosure.

An obligation is the Federal government's legal commitment to pay the Federal share of a project. Projects for which funds have been obligated are not necessarily initiated or completed in the program year, and the amount of the obligation will not necessarily equal the total cost of the project. For Federal Transit Administration (FTA) projects, obligation occurs when the FTA grant is awarded. For Federal Highway Administration (FHWA) projects, obligation occurs when a project agreement is executed and the state or grantee requests that the funds be committed to a project.

In addressing FAST Act requirements, this report lists all transportation projects in the region that had obligations during state fiscal year 2021 (July 1, 2020 – June 30, 2021). The Annual Listing of Obligated Projects is consistent with the project listing in the TIP. This includes project description, designation number, as well as the amount of funds programmed in the TIP and its funding source; see Appendix B for list of applicable funding sources.

SUMMARY OF OBLIGATED PROJECTS

Total Obligation

Projects are obligated by three sponsoring agencies in the MACOG Region: Local Public Agencies (LPAs), Transit, and the Indiana Department of Transportation (INDOT). Figure 1 shows the funding breakdown of the projects that were obligated by each agency in SFY 2021. The total obligation in the MACOG region was approximately \$106.9 million. State sponsored projects consisted of \$65.1 million in obligations, locally sponsored projects reached over \$19.9 million, and transit projects obligated for \$21.9 million.

The remainder of this report will focus on the LPA sponsored projects, showing a breakdown by county, funding source, and project type. Additionally, profile sheets are included for each project and categorized by county. These sheets show project location, type, and obligation amounts.

A more detailed breakdown of obligations within SFY 2021 can be found in Appendix C.

Figure 1: Total Obligation by Sponsoring Agencies



LPA OBLIGATED PROJECT SUMMARY

Funding Breakdown by County

In SFY 2021, there were 36 projects sponsored by LPAs that saw obligations in the MACOG region for a total of roughly \$19.9 million. These LPAs included the cities of Goshen, Nappanee, Plymouth, South Bend, and Warsaw; the towns of Culver, North Liberty, and Winona Lake; the counties of Elkhart, Kosciusko, Marshall, and St. Joseph. Figure 2 shows the total amount of funds that were obligated in each county. St. Joseph County had the highest amount of obligations, with nearly \$14.8 million. Elkhart County obligated nearly \$2 million. Kosciusko and Marshall Counties came in with a combined total of nearly \$3.2 million in obligated funds.

Figure 3 shows the total number of projects obligated in each county. 8 projects had obligations in St. Joseph County. In Elkhart County, 10 projects obligated. Combined, Kosciusko and Marshall Counties had 18 projects obligate.

Figure 2: Total LPA Obligated Funds by County

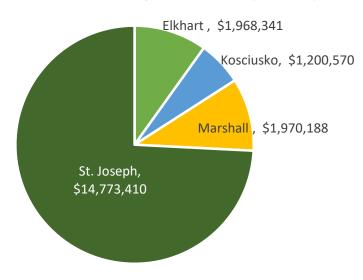
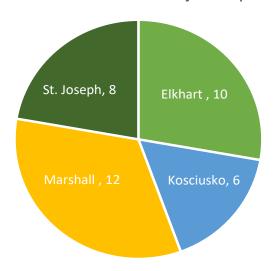


Figure 3: Total Count of LPA Projects by County



Funding Type Breakdown

There were 8 funding sources used on obligated projects in SFY 2021 (see Appendix B for descriptions of each funding source). Figure 4 depicts the amount of federal funds obligated by funding type. The Surface Transportation Block Grant Program (STBG) Groups I-IV had the most obligated at approximately \$14.8 million. Bridge funding amounted to nearly \$900,000. The Highway Safety Improvement Program (HSIP), Transportation Alternative Program (TAP), and Congestion Mitigation Air Quality (CMAQ) totaled nearly \$4.2 million.

Figure 4: Total LPA Obligations by Funding Type

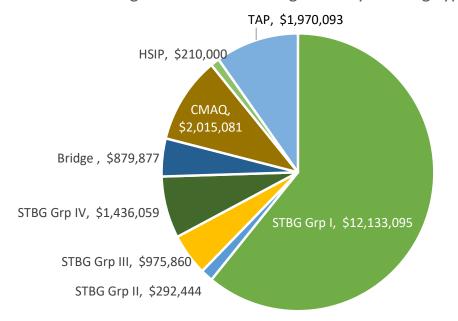


Figure 5: Total LPA Count of Projects by Funding Type

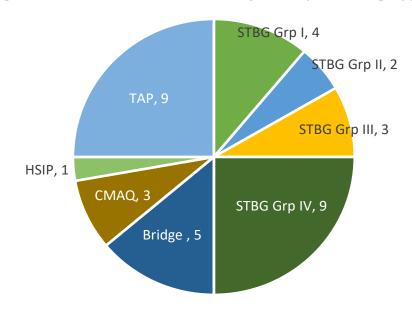


Figure 5 shows the total number of obligated projects by each funding source. STBG Groups I - IV had the most projects obligated at 18 projects, which made up nearly 49% of the total projects. The next highest was TAP funding, with 9 projects, followed by Bridge funding with 5 projects, CMAQ with 3 projects, and HSIP with 1 project.

Project Type Breakdown

Projects can also be broken down by project type. There were 6 project types that obligated in SFY 2021; Local Roads, Bridge, Safety, Transportation Enhancement (TE), Intersection, and Bike/Pedestrian Facilities. See Appendix A for more information on each project type.

Figure 6 shows the total amount of funds obligated in SFY 2021 for each project type and Figure 7 shows the total number of projects by project type. Local Road projects had the most funding at \$12.2 million obligated, or 61.2% of total obligations. On the other hand, Bridge projects had the highest number of projects, with 13 projects or 36% of total LPA projects.

The following pages include project profiles, with detailed maps for each project, highlighting the project's DES number, location, sponsor, TIP programmed funding, and obligation amount. The areal imagery for the mapping was collected in calendar year 2020 and highlights many of the completed or under construction projects.

Figure 6: Total LPA Obligation by Project Type

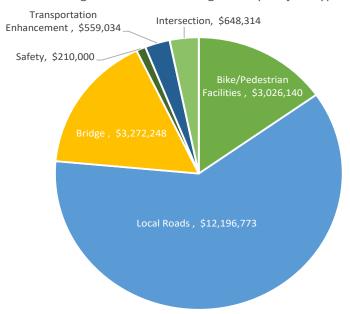
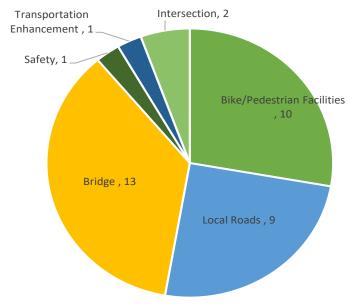


Figure 7: Total LPA Count of Project Types



LPA PROJECT PROFILES

ELKHART COUNTY

Local Public Agency Obligated Projects State Fiscal Year 2021

DES#	Project Description / Location	Sponsor	County	Project Type	Funding Type	Fede	rally Programmed	Pre	eviously Obligated	SFY 2021 Obligated		Total Obligation	Unobligated Balance
1592887	Countywide Bridge Inspection and Inventory Program for Cycle Years 2018-2021	Elkhart County	Elkhart	Bridge	Bridge	\$	379,388	\$	369,321	\$ 170,094	\$	539,415	\$ -
1700310	CR 17 Multi-Use Path: From US 33 to CR 45	Elkhart County	Elkhart	Bike/Ped Facilities	CMAQ	\$	3,319,645	\$	256,880	\$ 154,040	\$	410,920	\$ 2,908,725
1702848	CR 40: from SR 19 to CR 7	Elkhart County	Elkhart	Local Road	STBG Grp IV	\$	1,893,340	\$	320,448	\$ 330,944	\$	651,392	\$ 1,241,948
1900465	Bridge No 312: on CR 142 over Turkey Creek	Elkhart County	Elkhart	Bridge	STBG Grp IV	\$	2,085,128	\$	-	\$ 239,808	\$	239,808	\$ 1,845,320
1902829	Bridge 145: on County Road 26 over Baugo Creek	Elkhart County	Elkhart	Bridge	Bridge	\$	1,952,522	\$	-	\$ 323,35	. \$	323,351	\$ 1,629,171
1400715	Wilden Ave: Rock Run Creek to 6th St	Goshen	Elkhart	Local Road	STBG Grp II	\$	4,888,920	\$	1,000,448	\$ 43,030	\$	1,043,478	\$ 3,845,442
1400995	Ninth St Multi-Use Path: from College Ave to Purl St	Goshen	Elkhart	Bike/Ped Facilities	TAP	\$	1,400,000	\$	1,347,172	\$ 17,660	\$	1,364,832	\$ 35,168
1401747	Kercher Road: from Dierdorff to US 33	Goshen	Elkhart	Local Road	STBG Grp II	\$	4,836,100	\$	4,576,876	\$ 249,414	\$	4,826,290	\$ 9,810
1702862	Woodview Dr. from N. Main St. (SR 19) to Oakland Ave. (Co Rd 7)	Nappanee	Elkhart	Local Road	STBG Grp III	\$	2,946,824	\$	576,424	\$ 40,000	\$	616,424	\$ 2,330,400
1401749	CR 18 at CR 13 and CR 115 Intersection	Elkhart County	Elkhart	Intersection	CMAQ	\$	3,068,112	\$	328,112	\$ 400,000	\$	728,112	\$ 2,340,000

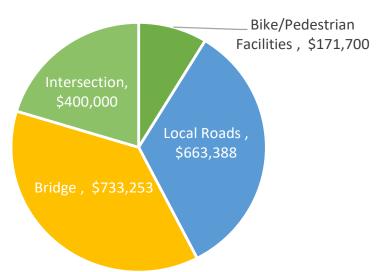
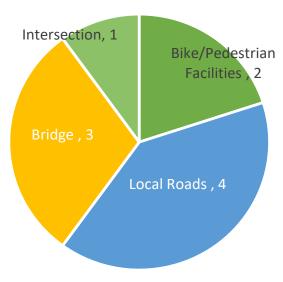


Figure 8: Elkhart County - Obligations by Project Type





Project Location: CR 18 at CR 13 and CR 115 Intersection

Sponsor:Elkhart County

County: Elkhart





Funding

Total Federal Funds: \$3,068,112

Funding Type(s): CMAQ

Obligation

Previous FY: \$328,112

SFY 2021: \$400,000

Total: \$728,112

Unobligated Balance

Total Unobligated: \$2,340,000

Project Location: Countywide Bridge Inspection and Inventory Program for Cycle Years 2018-2021

Sponsor:Elkhart County

County: Elkhart



Funding

Total Federal Funds: \$379,388

Funding Type(s): Bridge

Obligation

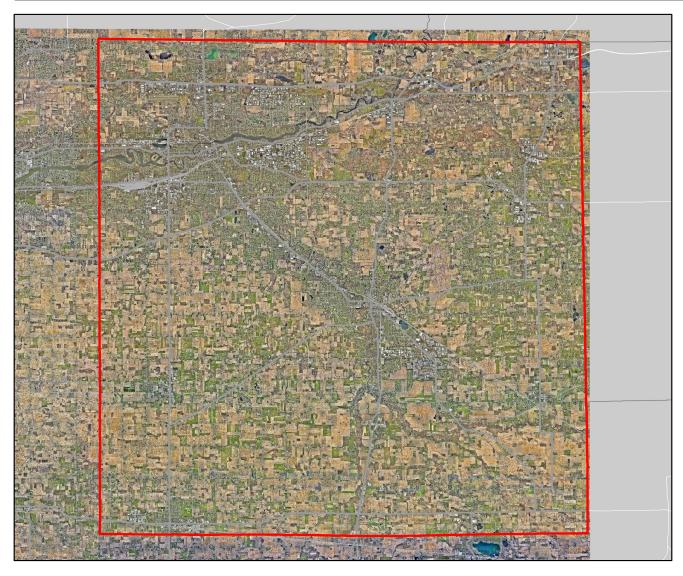
Previous FY: \$369,321

SFY 2021: \$170,094

Total: \$539,415

Unobligated Balance

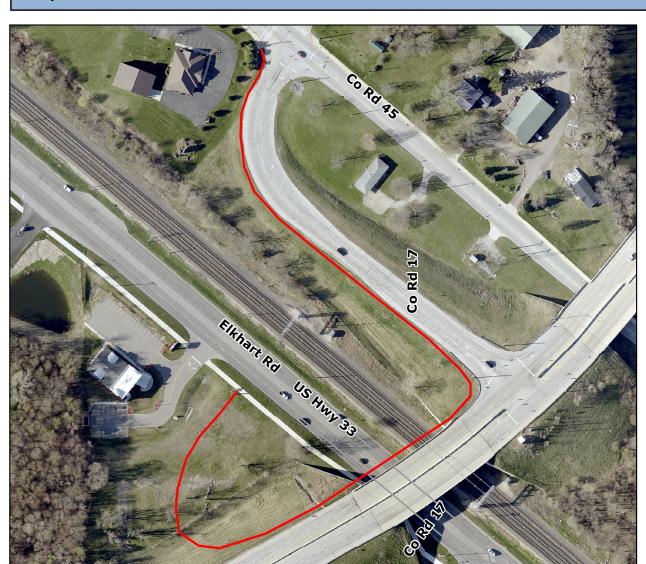
Total Unobligated: \$-



Project Location: CR 17 Multi-Use Path: From US 33 to CR 45

Sponsor:Elkhart County

County: Elkhart





Funding

Total Federal Funds: \$3,319,645

Funding Type(s): CMAQ

Obligation

Previous FY: \$256,880

SFY 2021: \$154,040

Total: \$410,920

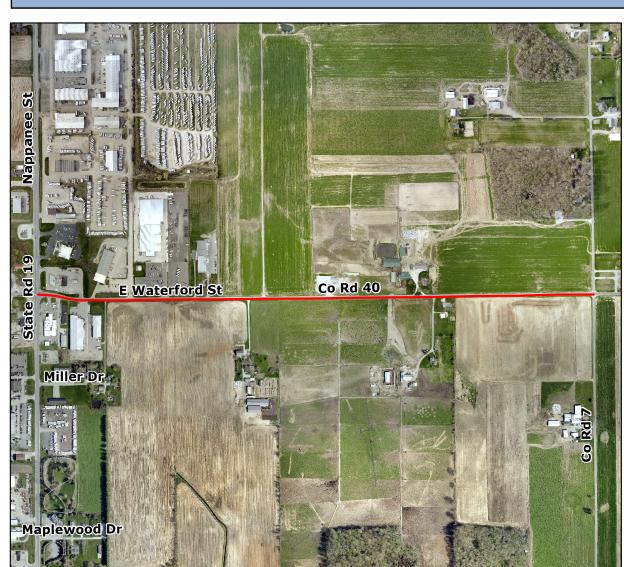
Unobligated Balance

Total Unobligated: \$2,908,725

Project Location: CR 40: from SR 19 to CR 7

Sponsor:Elkhart County

County: Elkhart





Funding

Total Federal Funds: \$1,893,340

Funding Type(s): STBG Grp IV

Obligation

Previous FY: \$320,448

SFY 2021: \$330,944

Total: \$651,392

Unobligated Balance

Total Unobligated: \$1,241,948

Project Location: Bridge No 312: on CR 142 over Turkey Creek

Sponsor:Elkhart County

County: Elkhart





Funding

Total Federal Funds: \$2,085,128

Funding Type(s): STBG Grp IV

Obligation

Previous FY: \$-

SFY 2021: \$239,808

Total: \$239,808

Unobligated Balance

Total Unobligated: \$1,845,320

Project Location: Bridge 145: on CR 26 over Baugo Creek

Sponsor:Elkhart County

County: Elkhart





Funding

Total Federal Funds: \$1,952,522

Funding Type(s): Bridge

Obligation

Previous FY: \$-

SFY 2021: \$323,351

Total: \$323,351

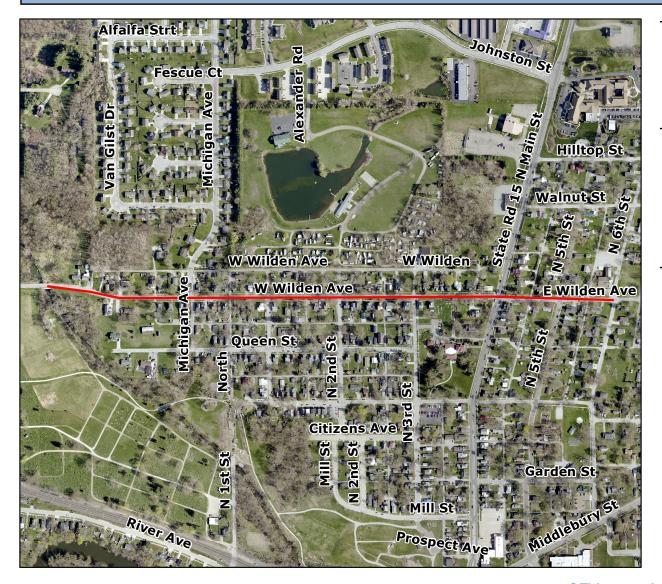
Unobligated Balance

Total Unobligated: \$1,629,171

Project Location: Wilden Ave: Rock Run Creek to 6th St

Sponsor:Goshen

County: Elkhart





Funding

Total Federal Funds: \$4,888,920

Funding Type(s): STBG Grp II

Obligation

Previous FY: \$1,000,448

SFY 2021: \$43,030

Total: \$1,043,478

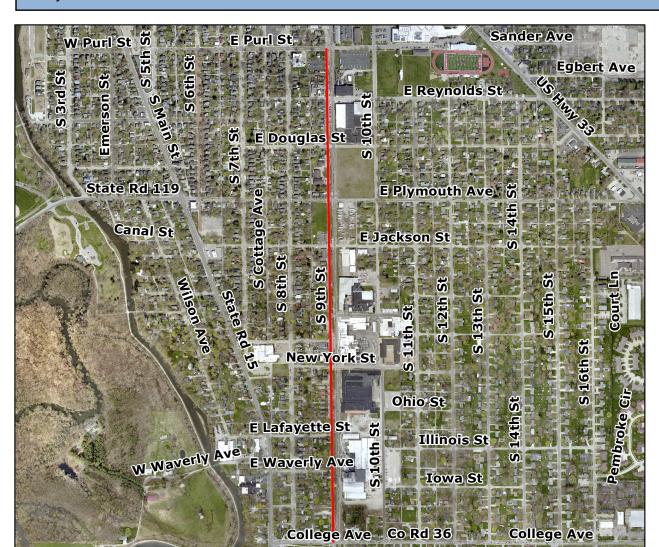
Unobligated Balance

Total Unobligated: \$3,845,442

Project Location: Ninth St Multi-Use Path: from College Ave to Purl St

Sponsor:Goshen

County: Elkhart





Funding

Total Federal Funds: \$1,400,000

Funding Type(s): TAP

Obligation

Previous FY: \$1,347,172

SFY 2021: \$17,660

Total: \$1,364,832

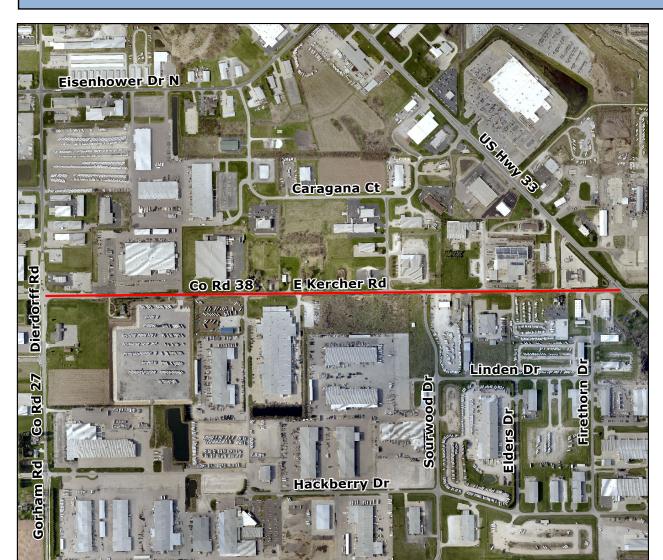
Unobligated Balance

Total Unobligated: \$35,168

Project Location: Kercher Road: from Dierdorff to US 33

Sponsor:Goshen

County: Elkhart





Funding

Total Federal Funds: \$4,836,100

Funding Type(s): STBG Grp II

Obligation

Previous FY: \$4,576,876

SFY 2021: \$249,414

Total: \$4,826,290

Unobligated Balance

Total Unobligated: \$9,810

Project Location: Woodview Dr. from N. Main St. (SR 19) to Oakland Ave. (Co Rd 7)

Sponsor:Nappanee

County: Elkhart



Funding

Total Federal Funds: \$2,946,824

Funding Type(s): STBG Grp III

Obligation

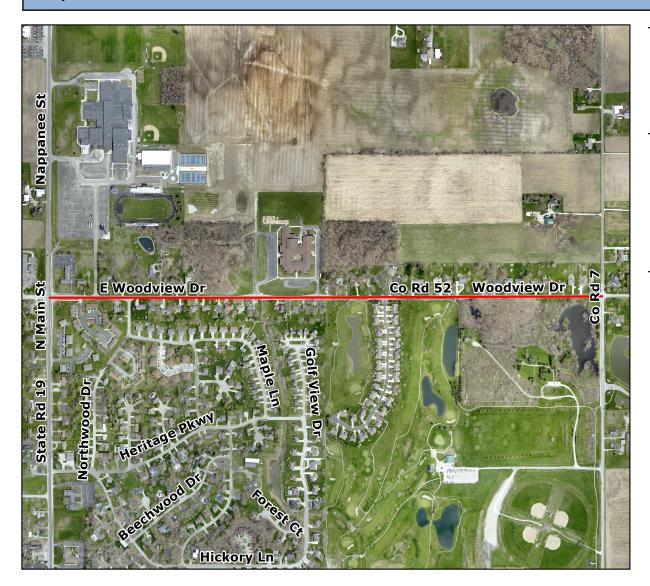
Previous FY: \$576,424

SFY 2021: \$40,000

Total: \$616,424

Unobligated Balance

Total Unobligated: \$2,330,400



KOSCIUSKO COUNTY

Local Public Agency Obligated Projects State Fiscal Year 2021

DES#	Project Description / Location	Sponsor	County	Project Type	Funding Type	Fede	rally Programmed	Pre	eviously Obligated	S	FY 2021 Obligated	1	Total Obligation	Uno	bligated Balance
1592891	Countywide Bridge Inspection and Inventory Program for Cycle Years 2018-2021	Kosciusko County	Kosciusko	Bridge	STBG Grp IV	\$	168,482	\$	211,887	\$	8,512	\$	220,400	\$	-
1902838	Bridge #30: on Beer Road over Turkey Creek	Kosciusko County	Kosciusko	Bridge	Bridge	\$	1,516,960	\$	-	\$	212,800	\$	212,800	\$	1,304,160
1702849	Anchorage Rd (CR 200 N) from SR 15 to Biomet Dr	Warsaw	Kosciusko	Local Road	STBG Grp III	\$	3,011,763	\$	307,200	\$	430,448	\$	737,648	\$	2,274,115
1702850	Sheridan St, E Clark, & E Ft Wayne St - Between Colfax St and Cook St	Warsaw	Kosciusko	Bike/Ped Facilities	TAP	\$	1,345,371	\$	138,880	\$	90,496	\$	229,376	\$	1,115,995
1802784	Hickory St from Market St to Main St	Warsaw	Kosciusko	Safety	HSIP	\$	674,400	\$	436,529	\$	210,000	\$	646,529	\$	27,871
1600788	Intersection of Argonne Rd, Winona Ave, Kings Highway and Park Ave	Winona Lake	Kosciusko	Intersection	STBG Grp IV	\$	1,342,992	\$	279,672	\$	248,314	\$	527,986	\$	815,006



Figure 10: Kosciusko County - Obligations by Project Type



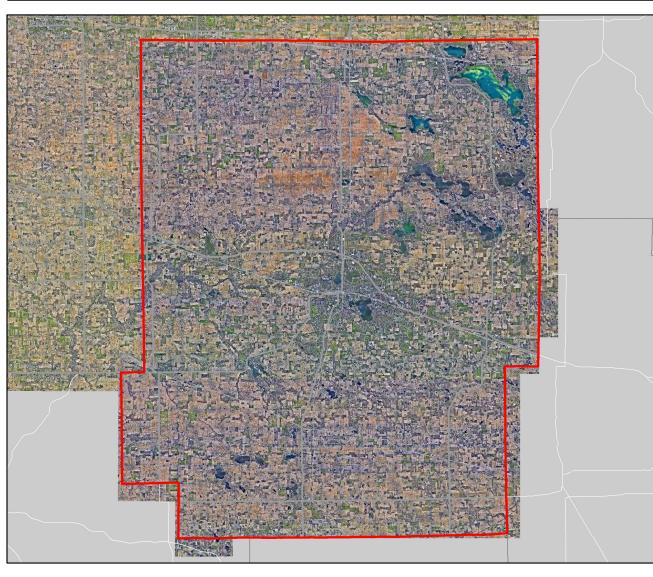


Project Location: Countywide Bridge Inspection and Inventory Program for Cycle Years 2018-2021

Sponsor:Kosciusko County

County: Kosciusko





Funding

Total Federal Funds: \$168,482

Funding Type(s): Bridge

Obligation

Previous FY: \$211,887

SFY 2021: \$8,512

Total: \$220,400

Unobligated Balance

Total Unobligated: \$-

Project Location: Bridge #30: on Beer Road over Turkey Creek

Sponsor:Kosciusko County

County: Kosciusko





Funding

Total Federal Funds: \$1,516,960

Funding Type(s): Bridge

Obligation

Previous FY: \$-

SFY 2021: \$212,800

Total: \$212,800

Unobligated Balance

Total Unobligated: \$1,304,160

Project Location: Anchorage Rd (CR 200 N) from SR 15 to Biomet Dr

Sponsor:Warsaw

County: Kosciusko





Funding

Total Federal Funds: \$3,011,763

Funding Type(s): STBG Grp III

Obligation

Previous FY: \$307,200

SFY 2021: \$430,448

Total: \$737,648

Unobligated Balance

Total Unobligated: \$2,274,115

Project Location: Sheridan St, E Clark, & E Ft Wayne St - Between Colfax St and Cook St

Sponsor:Warsaw

County: Kosciusko





Total Federal Funds: \$1,345,371

Funding Type(s): TAP

Obligation

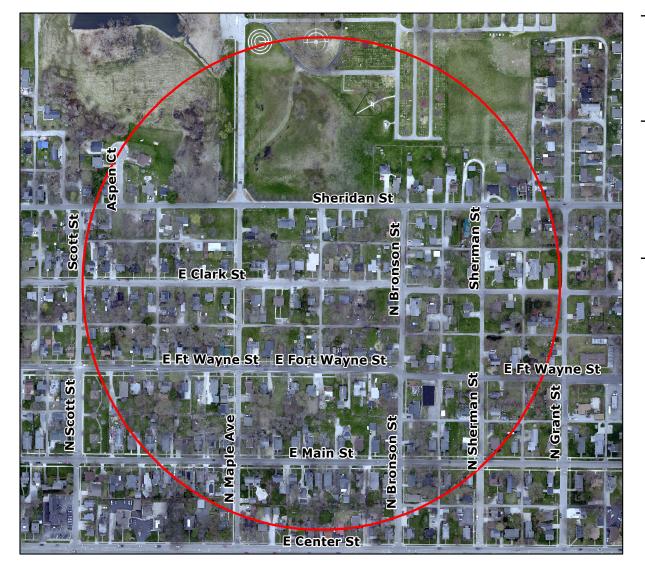
Previous FY: \$138,880

SFY 2021: \$90,496

Total: \$229,376

Unobligated Balance

Total Unobligated: \$1,115,995

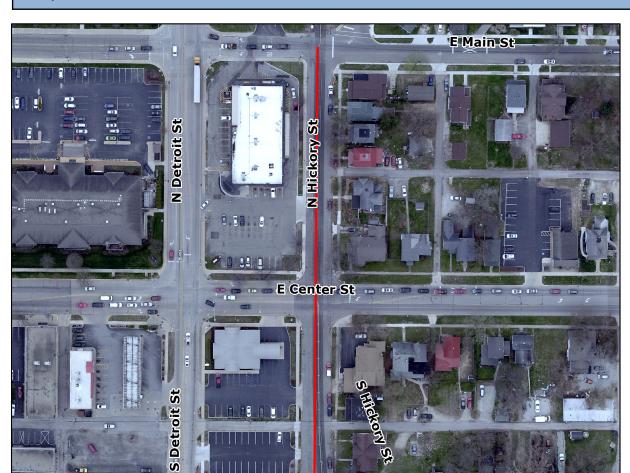


Project Location: Hickory St: from Market St to Main St

Sponsor:Warsaw

County: Kosciusko





E Market St

Funding

Total Federal Funds: \$674,400

Funding Type(s): HSIP

Obligation

Previous FY: \$436,529

SFY 2021: \$210,000

Total: \$646,529

Unobligated Balance

Total Unobligated: \$27,871.00

Project Location: Intersection of Argonne Rd, Winona Ave, Kings Highway and Park Ave

Sponsor:Winona Lake

County: Kosciusko



Funding

Total Federal Funds: \$1,342,992

Funding Type(s): STBG Grp IV

Obligation

Previous FY: \$279,672

SFY 2021: \$248,314

Total: \$527,986

Unobligated Balance

Total Unobligated: \$815,006



MARSHALL COUNTY

Local Public Agency Obligated Projects State Fiscal Year 2021

DES#	Project Description / Location	Sponsor	County	Project Type	Funding Type	Fede	rally Programmed	Pre	eviously Obligated	SFY 2021 Obligated	т	otal Obligation	Unobligated Balance
1383350	Academy Rd and College Ave	Culver	Marshall	Bike/Ped Facilities	TAP	\$	239,200	\$	41,384	\$ 10,443	\$	51,827	\$ 187,373
1801238	SR 10 Sidewalks from School St to N. Lakeshore Dr	Culver	Marshall	Bike/Ped Facilities	TAP	\$	201,742	\$	58,258	\$ 208,606	\$	266,864	\$ -
1801239	West Jefferson Streetscape Improvements	Culver	Marshall	Transportation Enhancement	TAP	\$	668,869	\$	103,531	\$ 559,034	\$	662,565	\$ 6,304
1801120	Lake Max Trail Phase 2 - Culver Park to W Shore Drive	Culver	Marshall	Bike/Ped Facilities	TAP	\$	1,078,257	\$	177,743	\$ 66,212	\$	243,955	\$ 834,302
2001807	Bike/Ped Trail, Slate St, Jefferson and Cass	Culver	Marshall	Bike/Ped Facilities	TAP	\$	320,000	\$	-	\$ 89,980	\$	89,980	\$ 230,020
1592161	Countywide Bridge Inspection and Inventory Program for Cycle Years 2018-2021	Marshall County	Marshall	Bridge	STBG Grp IV	\$	247,765	\$	240,058	\$ 75,841	\$	315,899	\$ -
1600931	Bridge 73 carrying King Rd over the Yellow River	Marshall County	Marshall	Bridge	Bridge	\$	1,996,340	\$	245,520	\$ 52,260	\$	297,780	\$ 1,698,560
1702838	Marshall County Bridge #120: South Upas Road over Yellow River	Marshall County	Marshall	Bridge	STBG Grp IV	\$	3,677,240	\$	225,681	\$ 48,000	\$	273,681	\$ 3,403,559
1702839	Marshall County Bridge #87: 11th Road over Yellow River	Marshall County	Marshall	Bridge	STBG Grp IV	\$	1,806,281	\$	229,960	\$ 48,000	\$	277,960	\$ 1,528,321
1902820	Marshall County Bridge #232: Randolph Dr over Yellow River	Marshall County	Marshall	Bridge	STBG Grp IV	\$	2,742,880	\$	-	\$ 283,040	\$	283,040	\$ 2,459,840
1600926	Hoham Drive starting at N Michigan Street to 400' W of Western Avenue	Plymouth	Marshall	Local Road	STBG Grp III	\$	2,820,410	\$	289,044	\$ 505,412	\$	794,456	\$ 2,025,954
1702837	East LaPorte Street Footbridge over the Yellow River	Plymouth	Marshall	Bike/Ped Facilities	TAP	\$	1,350,890	\$	286,360	\$ 23,360	\$	309,720	\$ 1,041,170

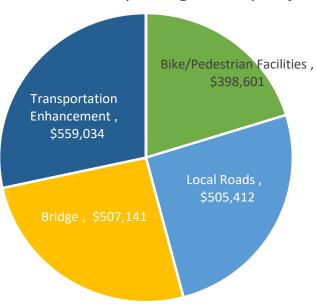
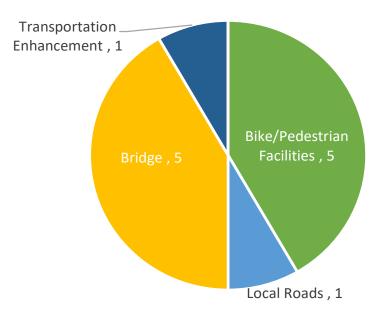


Figure 12: Marshall County - Obligations by Project Type

Figure 13: Marshall County - Count of Projects by Project Type

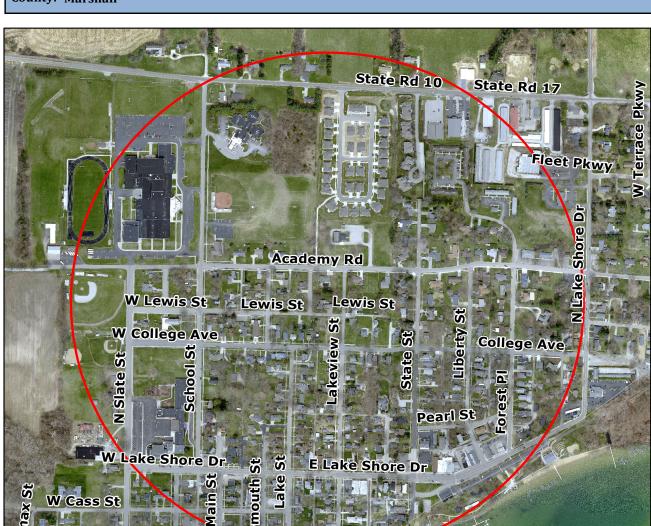


Project Location: Academy Rd and College Ave

W Washington St

Sponsor:Culver

County: Marshall



E Washington St



Funding

Total Federal Funds: \$201,742

Funding Type(s): TAP

Obligation

Previous FY: \$58,258

SFY 2021: \$208,606

Total: \$266,864

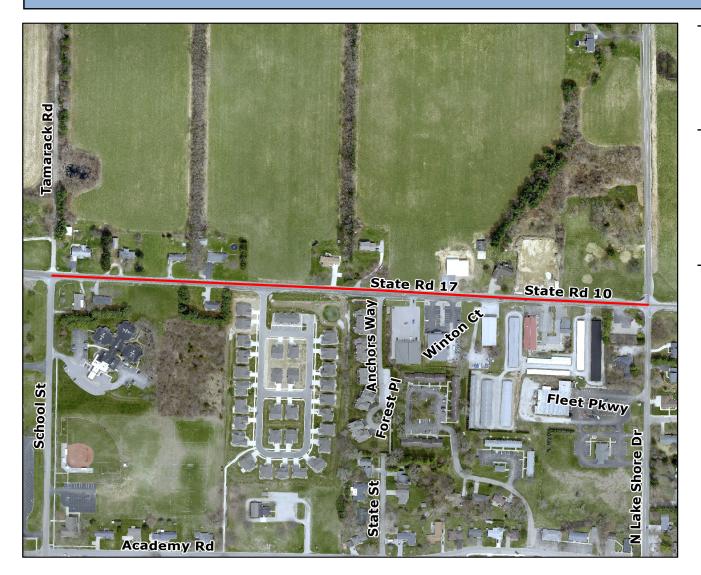
Unobligated Balance

Total Unobligated: \$-

Project Location: SR 10 Sidewalks from School St to N. Lakeshore Dr

Sponsor:Culver

County: Marshall





Funding

Total Federal Funds: \$201,742

Funding Type(s): TAP

Obligation

Previous FY: \$58,258

SFY 2021: \$208,606

Total: \$266,864

Unobligated Balance

Total Unobligated: \$-

Project Location: West Jefferson Streetscape Improvements

Sponsor:Culver

County: Marshall





Funding

Total Federal Funds: \$668,869

Funding Type(s): TAP

Obligation

Previous FY: \$103,531

SFY 2021: \$559,034

Total: \$662,565

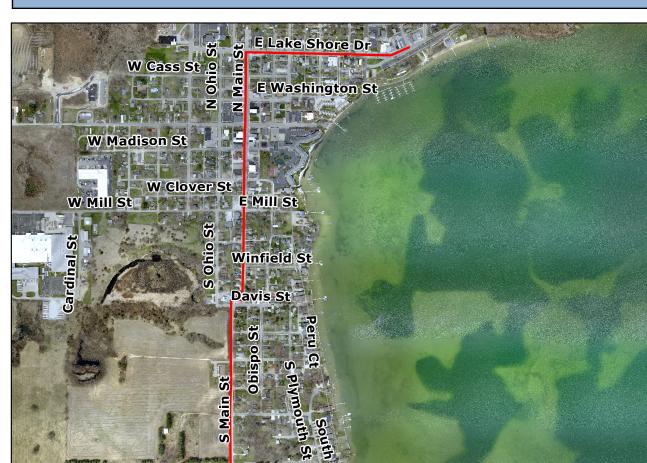
Unobligated Balance

Total Unobligated: \$6,304

Project Location: Lake Max Trail Phase 2 - Culver Park to W Shore Drive

Sponsor:Culver

County: Marshall



W Shore Dr

Clark St



Funding

Total Federal Funds: \$1,078,257

Funding Type(s): TAP

Obligation

Previous FY: \$177,743

SFY 2021: \$66,212

Total: \$243,955

Unobligated Balance

Total Unobligated: \$834,302

Project Location: Bike/Ped Trail, Slate St, Jefferson and Cass

Sponsor:Culver

County: Marshall



Funding

Total Federal Funds: \$320,000

Funding Type(s): TAP

Obligation

Previous FY: \$-

SFY 2021: \$89,980

Total: \$89,980

Unobligated Balance

Total Unobligated: \$230,020



Project Location: Countywide Bridge Inspection and Inventory Program for Cycle Years 2018-2021

Sponsor:Marshall County

County: Marshall



Funding

Total Federal Funds: \$247,765

Funding Type(s): STBG Grp IV

Obligation

Previous FY: \$240,058

SFY 2021: \$75,841

Total: \$315,899

Unobligated Balance

Total Unobligated: \$-

Project Location: Bridge No. 73 carrying King Rd over the Yellow River

Sponsor:Marshall County

County: Marshall





Funding

Total Federal Funds: \$1,996,340

Funding Type(s): Bridge

Obligation

Previous FY: \$245,520

SFY 2021: \$52,260

Total: \$297,780

Unobligated Balance

Total Unobligated: \$1,698,560

Project Location: Marshall County Bridge #120: South Upas Road over Yellow River

Sponsor:Marshall County

County: Marshall





Total Federal Funds: \$3,677,240

Funding Type(s): STBG Grp IV

Obligation

Previous FY: \$225,681

SFY 2021: \$48,000

Total: \$273,681

Unobligated Balance

Total Unobligated: \$3,403,559



Project Location: Marshall County Bridge #87: 11th Road over Yellow River

Sponsor:Marshall County

County: Marshall





Funding

Total Federal Funds: \$1,806,281

Funding Type(s): STBG Grp IV

Obligation

Previous FY: \$229,960

SFY 2021: \$48,000

Total: \$277,960

Unobligated Balance

Total Unobligated: \$1,528,321

Project Location: Marshall County Bridge #232: Randolph Dr over Yellow River

Sponsor:Marshall County

County: Marshall





Funding

Total Federal Funds: \$2,742,880

Funding Type(s): STBG Grp IV

Obligation

Previous FY: \$-

SFY 2021: \$283,040

Total: \$283,040

Unobligated Balance

Total Unobligated: \$2,459,840

Project Location: Hoham Drive starting at N Michigan Street to 400' W of Western Avenue

Sponsor:Plymouth

County: Marshall



Funding

Total Federal Funds: \$2,820,410
Funding Type(s): STBG Grp III

Obligation


Previous FY: \$289,044

SFY 2021: \$505,412

Total: \$794,456

Unobligated Balance

Total Unobligated: \$2,025,954



Project Location: East LaPorte Street Footbridge over the Yellow River

Sponsor:Plymouth

County: Marshall





Funding

Total Federal Funds: \$1,350,890

Funding Type(s): TAP

Obligation

Previous FY: \$286,360

SFY 2021: \$23,360

Total: \$309,720

Unobligated Balance

Total Unobligated: \$1,041,170

ST. JOSEPH COUNTY

Local Public Agency Obligated Projects State Fiscal Year 2021

DES#	Project Description / Location	Sponsor	County	Project Type	Funding Type	Federa	ally Programmed	Pre	eviously Obligated	SFY 2021 Obligate	ı	Total Obligation	Unobligated Balance
1592436	Potato Creek Trail - Stellar Community	North Liberty	St. Joseph	Bike/Ped Facilities	TAP	\$	1,535,440	\$	399,080	\$ 904,3)2 \$	1,303,382	\$ 232,058
1401810	Coal Line Trail Phase 1 from Lincolnway W to Riverside Dr	South Bend	St. Joseph	Bike/Ped Facilities	CMAQ	\$	1,872,000	\$	455,540	\$ 1,461,0	1 \$	1,916,581	\$ -
1902178	Olive St from Indiana Ct to Tucker Dr. Phase II	South Bend	St. Joseph	Local Road	STBG Grp1	\$	950,000	\$	-	\$ 76,0	00 \$	76,000	\$ 874,000
1593056	Countywide Bridge Inspection and Inventory Program for Cycle Years 2020-2023	St. Joseph County	St. Joseph	Bridge	Bridge	\$	891,135	\$	-	\$ 121,3	'2 \$	121,372	\$ 769,763
1400639	Douglas from Ivy to SR 23 including intersection at Ironwood	St. Joseph County	St. Joseph	Local Road	STBG Grp1	\$	13,810,000	\$	3,180,000	\$ 10,367,9	25 \$	13,547,925	\$ 262,075
1702152	Douglas Road over Juday Creek Bridge #191	St. Joseph County	St. Joseph	Bridge	STBG Grp1	\$	990,000	\$	-	\$ 846,4	53 \$	846,463	\$ 143,537
1702153	Ironwood Road over Juday Creek Bridge #192	St. Joseph County	St. Joseph	Bridge	STBG Grp1	\$	1,080,000	\$	-	\$ 842,7)7 \$	842,707	\$ 237,293
1702832	Pierce Road from US 31 to Miami Hwy	St. Joseph County	St. Joseph	Local Road	STBG Grp IV	\$	5,780,800	\$	921,780	\$ 153,6	00 \$	1,075,380	\$ 4,705,420

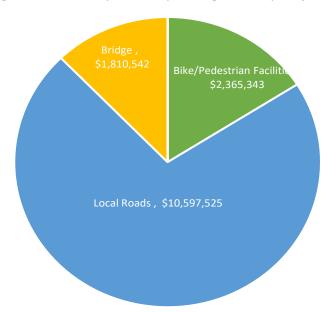
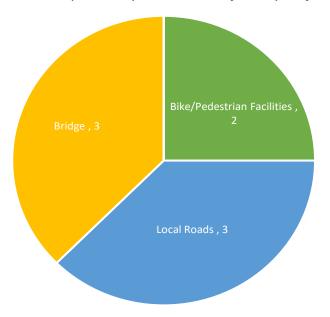


Figure 14: St. Joesph County - Obligations by Project Type



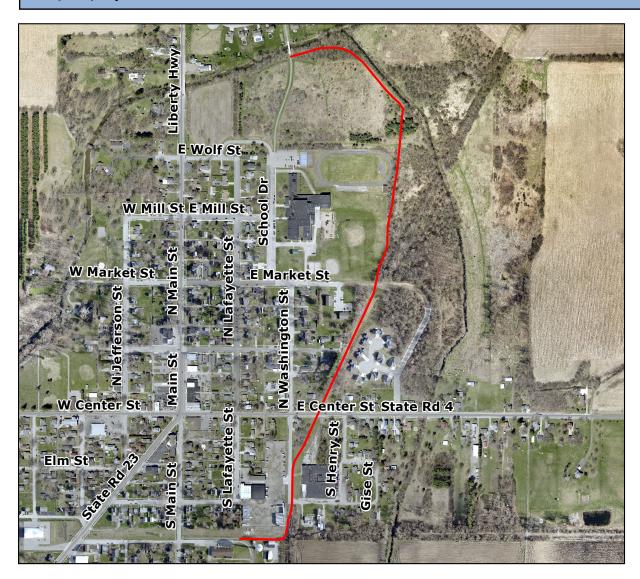


Project Location: Potato Creek Trail - Stellar Community

Sponsor:North Liberty

County: St. Joseph





Funding

Total Federal Funds: \$1,535,440

Funding Type(s): TAP

Obligation

Previous FY: \$399,080

SFY 2021: \$904,302

Total: \$1,303,382

Unobligated Balance

Total Unobligated: \$232,058

Project Location: Coal Line Trail Phase 1 from Lincolnway W to Riverside Dr

Sponsor:South Bend

County: St. Joseph





Funding

Total Federal Funds: \$1,872,000

Funding Type(s): CMAQ

Obligation

Previous FY: \$455,540

SFY 2021: \$1,461,041

Total: \$1,916,581

Unobligated Balance


Total Unobligated: \$-

Project Location: Olive St from Indiana Ct to Tucker Dr. Phase II

Sponsor:South Bend

County: St. Joseph





Funding

Total Federal Funds: \$950,000

Funding Type(s): STBG Grp I

Obligation

Previous FY: \$-

SFY 2021: \$76,000

Total: \$76,000

Unobligated Balance

Total Unobligated: \$874,000

Project Location: Douglas from Ivy to SR 23 including intersection at Ironwood

Sponsor:St. Joseph County

County: St. Joseph



Funding

Total Federal Funds: \$13,810,000

Funding Type(s): STBG Grp I

Obligation

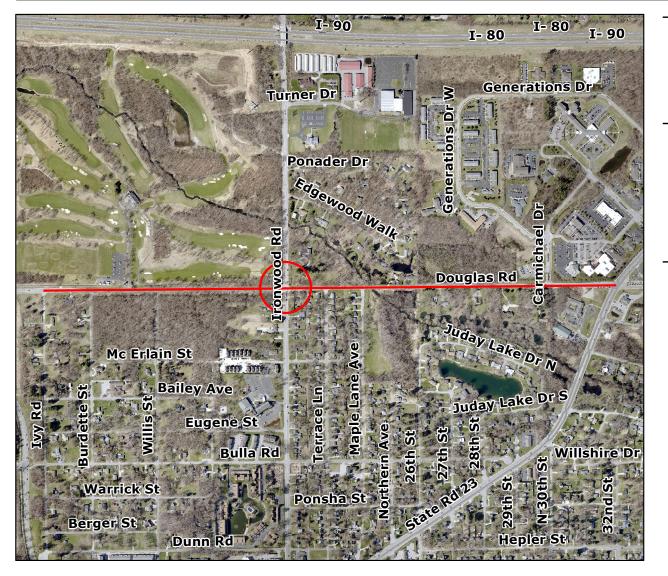
Previous FY: \$3,180,000

SFY 2021: \$10,367,925

Total: \$13,547,925

Unobligated Balance

Total Unobligated: \$262,075

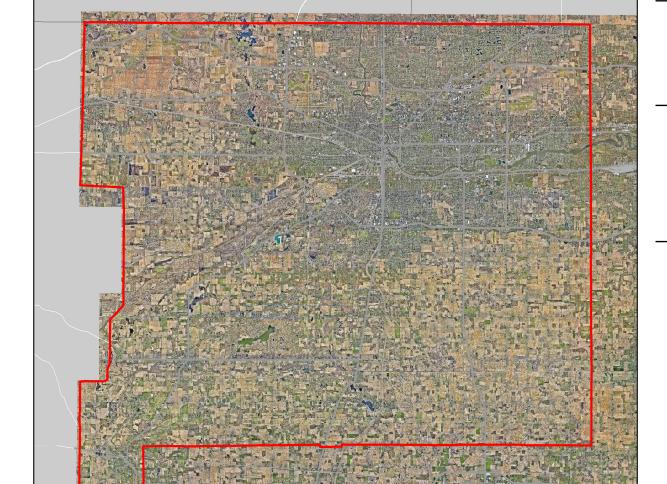


Project Location: Countywide Bridge Inspection and Inventory Program for Cycle Years 2020-2023

Sponsor:St. Joseph County

County: St. Joseph





Funding

Total Federal Funds: \$891,135

Funding Type(s): Bridge

Obligation

Previous FY: \$-

SFY 2021: \$121,372

Total: \$121,372

Unobligated Balance

Total Unobligated: \$769,763

Project Location: Douglas Road over Juday Creek Bridge #191

Sponsor:St. Joseph County

County: St. Joseph





Funding

Total Federal Funds: \$990,000

Funding Type(s): STBG Grp I

Obligation

Previous FY: \$-

SFY 2021: \$846,463

Total: \$846,463

Unobligated Balance

Total Unobligated: \$143,537



Project Location: Ironwood Road over Juday Creek Bridge #192

Sponsor:St. Joseph County

County: St. Joseph





Funding

Total Federal Funds: \$1,080,000

Funding Type(s): STBG Grp I

Obligation

Previous FY: \$-

SFY 2021: \$842,707

Total: \$842,707

Unobligated Balance

Total Unobligated: \$237,293

Project Location: Pierce Road from US 31 to Miami Hwy

Sponsor:St. Joseph County

County: St. Joseph





Funding

Total Federal Funds: \$5,780,800

Funding Type(s): STBG Grp IV

Obligation

Previous FY: \$921,780

SFY 2021: \$153,600

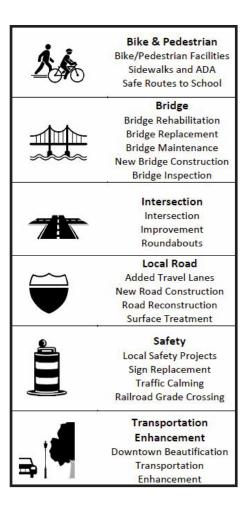
Total: \$1,075,380

Unobligated Balance

Total Unobligated: \$4,705,420

APPENDICES

Appendix A: Below find the project type icon and category of work represented in each project profile page.



Appendix B: Funding sources referenced in the SFY 2021 Annual List of Obligated Projects.

Surface Transportation Block Group Program (STBG)

The Surface Transportation Block Group Program (STBG) is the primary funding source for transportation projects. It is separated into several categories: Group I, Group II, Group IV, and State.

Group I — This is designated for use for urbanized areas with populations of at least 200,000. In the Michiana region, it is available for the South Bend Urbanized Area.

Group II – This is designated for use for urbanized areas with populations greater than or equal to 50,000 but less than 200,000. In the Michiana region, it is available to the Elkhart/Goshen Urbanized Area.

Group III – Is available for use in cities and towns greater or equal to 5,000 but less than 50,000. In the Michiana region, it is available to Nappanee, Plymouth, and Warsaw.

Group IV – is available for use in towns in rural areas that have populations under 5,000 and non-urbanized portions of counties.

Transportation Alternative Program (TAP)

Transportation Alternative Program (TAP) provides funding for programs and projects defined as transportation alternatives. TAP projects could include bicycle and pedestrian facilities, improving access to public transportation, community improvement activities, safe routes to school sidewalk projects, and projects for constructing roadways largely in the right-ofway of former Interstate System routes or other divided highways.

Congestion Mitigation Air Quality (CMAQ)

Congestion Mitigation Air Quality (CMAQ) provides flexible funding for transportation projects. Funding is available to reduce congestion and improve air quality for areas that do not meet NAAQS for ozone, carbon monoxide, or particulate matter (non-attainment) as well as for areas that were once out of compliance but now meet the standard (maintenance).

Bridge Funds

Bridge funds are available to all counties for bridge rehabilitations, replacements, and systematic preventative maintenance. Local public agency (LPA) must be in compliance with National Bridge Inspection Standards. To be eligible for bridge funding, a bridge must meet four (4) criteria: 1) it must be on NBI database 2) sufficiency rating of 80 or less 3) classified as structurally deficient or functionally obsolete 4) cannot have been rehabilitated or reconstructed in the last ten (10) years.

Highway Safety Improvement Program (HSIP)

The goal of the program is to achieve a significant reduction in traffic fatalities and injuries on all public roads. HSIP requires data driven and a strategic approach to improving road safety that focuses on performance.

Appendix C: A complete listing of SFY 2021 obligations

broken down by sponsor type.

Local Public Agency Obligated Projects State Fiscal Year 2021

1,000,246 C. Aut From SR191s CR77 Ethant Country Ethant Ethant Country Ethant Country Ethant Ethant Country Ethant Ethant Country Ethant Ethant Ethant Ethant Ethan Eth	DES#	Project Description / Location	Sponsor	County	Project Type	Funding Type	Federally P	rogrammed	Previously Ob	ligated	SFY 2021 Obligated	Total Obligation	Unobligated Balance
Table Control Contro	1592887			Elkhart	Bridge	Bridge	\$	379,388	\$	369,321	\$ 170,094	\$ 539,415	\$ -
1909495 Bodge No.312 on CR142 Over Turkey Creek Eithart Ecal Read ST8G Grp V S 2,085,178 S 39,044 S 39,044 S 293,008 S 2,285,178 S 1,281,179 S 1,281,1	1700310	CR 17 Multi-Use Path: From US 33 to CR 45		Elkhart	Bike/Ped Facilities	CMAQ	\$	3,319,645	\$:	256,880	\$ 154,040	\$ 410,920	\$ 2,908,725
1000229 Bridge 145 on County Noad 26 over Bauge Creek Ethant County Et	1702848	CR 40: from SR 19 to CR 7		Elkhart	Local Road	STBG Grp IV	\$	1,893,340	\$	320,448	\$ 330,944	\$ 651,392	\$ 1,241,948
1000725 Wilden Ave: Rock Run Creek to Gin St. Golphan Golp	1900465	Bridge No 312: on CR 142 over Turkey Creek		Elkhart	Bridge	STBG Grp IV	\$	2,085,128	\$	-	\$ 239,808	\$ 239,808	\$ 1,845,320
Nimith St Multi-Live Paths: from College Ave to Puri St Goldhen Elikhart Bike/Ped Facilities TAP S 1,400,000 S 1,347,172 S 17,660 S 1,364,832 S 35,31	1902829	Bridge 145: on County Road 26 over Baugo Creek		Elkhart	Bridge	Bridge	\$	1,952,522	\$	-	\$ 323,351	\$ 323,351	\$ 1,629,171
1401747 Kercher Road from Dierdorff to US 33 Gorben Eikhart Local Road STBG Grp III S 4,886,100 S 4,576,876 S 249,414 S 4,826,290 S 9,84	1400715	Wilden Ave: Rock Run Creek to 6th St	Goshen	Elkhart	Local Road	STBG Grp II	\$	4,888,920	\$ 1,0	000,448	\$ 43,030	\$ 1,043,478	\$ 3,845,442
Mode/Web Dr. from N. Main St. (SR 19) to Oakland Ave. (Co Rd 7)	1400995	Ninth St Multi-Use Path: from College Ave to Purl St	Goshen	Elkhart	Bike/Ped Facilities	ТАР	\$	1,400,000	\$ 1,	347,172	\$ 17,660	\$ 1,364,832	\$ 35,168
1002/49 CR 18 at CR 13 and CR 115 Intersection County Eithart Eithart Eithart County Eithart E	1401747	Kercher Road: from Dierdorff to US 33	Goshen	Elkhart	Local Road	STBG Grp II	\$	4,836,100	\$ 4,	576,876	\$ 249,414	\$ 4,826,290	\$ 9,810
1902/89 Countywide Bridge Inspection and Inventory County	1702862		Nappanee	Elkhart	Local Road	STBG Grp III	\$	2,946,824	\$!	576,424	\$ 40,000	\$ 616,424	\$ 2,330,400
Program for Cycle Years 2018-2021 County Rosciusko Bridge Bridge S 16,842 S 21,887 S 8,512 S 22,440 S S 1,304,141	1401749	CR 18 at CR 13 and CR 115 Intersection		Elkhart	Intersection	CMAQ	\$	3,068,112	\$	328,112	\$ 400,000	\$ 728,112	\$ 2,340,000
1702849 Anchorage Rd (CR 200 N) from SR 15 to Biomet Dr Warsaw Kosciusko Local Road STBG Grp III S 3,011,763 S 307,200 S 430,448 S 737,648 S 2,274,1	1592891			Kosciusko	Bridge	STBG Grp IV	\$	168,482	\$	211,887	\$ 8,512	\$ 220,400	\$ -
Sheridan St, E Clark, & E Ft Wayne St - Between Colfax St and Cook St Sheridan St, E Clark, & E Ft Wayne St - Between Colfax St and Cook St Warsaw Kosciusko Bike/Ped Facilities TAP \$ 1,345,371 \$ 138,880 \$ 90,496 \$ 229,376 \$ 1,115,500 Intersection of Argonne Rd, Winona Ave, Kings Highway and Park Ave Winona Lake Kosciusko Intersection STBG Grp IV \$ 1,342,992 \$ 279,672 \$ 248,314 \$ 527,986 \$ 815,600 Intersection of Argonne Rd, Winona Ave, Winona Lake Kosciusko Intersection STBG Grp IV \$ 1,342,992 \$ 279,672 \$ 248,314 \$ 527,986 \$ 815,600 Intersection of Argonne Rd, Winona Ave, Kings Highway and Park Ave Winona College Ave Marshall Bike/Ped Facilities TAP \$ 239,200 \$ 41,384 \$ 10,443 \$ 51,827 \$ 187,240 Intersection of Argonne Rd, Winona Ave, Winona Lake Kosciusko Intersection STBG Grp IV \$ 1,342,992 \$ 279,672 \$ 248,314 \$ 527,986 \$ 815,600 Intersection of Argonne Rd, Winona Ave, Winona Lake Kosciusko Intersection STBG Grp IV \$ 1,342,992 \$ 279,672 \$ 248,314 \$ 527,986 \$ 815,600 Intersection of Argonne Rd, Winona Ave, Winona Lake Kosciusko Intersection STBG Grp IV \$ 239,200 \$ 41,384 \$ 10,443 \$ 527,986 \$ 815,600 Intersection of Argonne Rd, Winona Ave, Winona Lake Kosciusko Intersection STBG Grp IV \$ 201,742 \$ 288,218 \$ 208,606 \$ 266,864 \$ 218,787 \$ 187,787 \$ 187,787 \$ 10,787,793 \$ 10,787,793 \$ 10,787,793 \$ 10,787,793 \$ 10,787,793 \$ 10,777	1902838	Bridge #30: on Beer Road over Turkey Creek		Kosciusko	Bridge	Bridge	\$	1,516,960	\$	-	\$ 212,800	\$ 212,800	\$ 1,304,160
1702850 Colfax St and Cook St Warsaw Kosciusko Bike/Ped Facilities TAP S 1,345,371 S 138,880 S 90,996 S 229,376 S 1,115,517	1702849	Anchorage Rd (CR 200 N) from SR 15 to Biomet Dr	Warsaw	Kosciusko	Local Road	STBG Grp III	\$	3,011,763	\$	307,200	\$ 430,448	\$ 737,648	\$ 2,274,115
Intersection of Argonne Rd, Winona Ave, Kings Highway and Park Ave	1702850		Warsaw	Kosciusko	Bike/Ped Facilities	TAP	\$	1,345,371	\$	138,880	\$ 90,496	\$ 229,376	\$ 1,115,995
1600/88 Kings Highway and Park Ave Winona Lake Kosciusko Intersection STBG Grp IV \$ 1,342,992 \$ 279,672 \$ 248,314 \$ 527,986 \$ 815,16 1383350 Academy Rd and College Ave Culver Marshall Bike/Ped Facilities TAP \$ 239,200 \$ 41,384 \$ 10,443 \$ 51,827 \$ 187,20 1801238 SR 10 Sidewalks from School St to N. Lakeshore Dr Culver Marshall Bike/Ped Facilities TAP \$ 201,742 \$ 58,258 \$ 208,606 \$ 266,864 \$ 662,565 \$ 663,500 1801239 West Jefferson Streetscape Improvements Culver Marshall Transportation Enhancement TAP \$ 668,869 \$ 103,531 \$ 559,034 \$ 662,565 \$ 6.3 1801120 Lake Max Trail Phase 2 - Culver Park to W Shore Drive Culver Marshall Bike/Ped Facilities TAP \$ 1,078,257 \$ 177,743 \$ 66,212 \$ 243,955 \$ 834,300 2001807 Bike/Ped Trail, Slate St, Jefferson and Cass Culver Marshall Bike/Ped Facilities TAP \$ 320,000 \$ - \$ 89,980 \$ 89,980	1802784		Warsaw	Kosciusko	Safety	HSIP	\$	674,400	\$	436,529	\$ 210,000	\$ 646,529	\$ 27,871
Ave Culver Marshall Bike/Ped Facilities TAP \$ 233,200 \$ 41,384 \$ 10,443 \$ 51,827 \$ 187,527 \$ 187,527 \$ 187,527 \$ 187,527 \$ 187,527 \$ 187,527 \$ 187,527 \$ 187,527 \$ 187,527 \$ 187,527 \$ 1801238 \$ SR 10 Sidewalks from School St to N. Lakeshore Dr Culver Marshall Bike/Ped Facilities TAP \$ 201,742 \$ 58,258 \$ 208,606 \$ 266,864 \$ 1801239 West Jefferson Streetscape Improvements Culver Marshall Transportation Enhancement TAP \$ 668,869 \$ 103,531 \$ 559,034 \$ 662,565 \$ 6,320 \$ 1801120 \$ 18	1600788		Winona Lake	Kosciusko	Intersection	STBG Grp IV	\$	1,342,992	\$	279,672	\$ 248,314	\$ 527,986	\$ 815,006
1801239 West Jefferson Streetscape Improvements Culver Marshall Transportation Enhancement TAP \$ 668,869 \$ 103,531 \$ 559,034 \$ 662,565 \$ 6,32 \$ 1801120 Lake Max Trail Phase 2 - Culver Park to W Shore Drive Culver Marshall Bike/Ped Facilities TAP \$ 1,078,257 \$ 177,743 \$ 66,212 \$ 243,955 \$ 834,32 \$ 201807 Bike/Ped Trail, Slate St., Jefferson and Culver Marshall Bike/Ped Facilities TAP \$ 320,000 \$ - \$ 89,980 \$ 89,980 \$ 230,000 \$ 1592161 Countywide Bridge Inspection and Inventory Program for Cycle Years 2018-2021 County Marshall Bridge STBG Grp IV \$ 247,765 \$ 240,058 \$ 75,841 \$ 315,899 \$ 1600931 Bridge 73 carrying King Rd over the Yellow River Marshall County Bridge #120: South Upas Road Marshall Bridge STBG Grp IV \$ 3,677,240 \$ 225,681 \$ 48,000 \$ 273,681 \$ 34,035 \$ 34,035 \$ 34,035 \$ 36,035 \$ 36,035 \$ 36,000 \$ 36,0	1383350		Culver	Marshall	Bike/Ped Facilities	TAP	\$	239,200	\$	41,384	\$ 10,443	\$ 51,827	\$ 187,373
1801239 West Jefferson Streetscape Improvements Culver Marshall Enhancement IAP 668,869 \$ 103,531 \$ 559,034 \$ 662,565 \$ 65.30 1801120 Lake Max Trail Phase 2 - Culver Park to W Shore Drive Culver Marshall Bike/Ped Facilities TAP \$ 1,078,257 \$ 177,743 \$ 66,212 \$ 243,955 \$ 834,300,000 2001807 Bike/Ped Trail, Slate St, Jefferson and Cass Culver Marshall Bike/Ped Facilities TAP \$ 320,000 \$ - \$ 89,980 \$ 89,980 \$ 230,000 1592161 Countywide Bridge Inspection and Inventory Program for Cycle Years 2018-2021 Marshall County Marshall Bridge STBG Grp IV \$ 247,765 \$ 240,058 \$ 75,841 \$ 315,899 \$ 1,698,500 1600931 Bridge 73 carrying King Rd over the Yellow River Marshall County Bridge #120: South Upas Road Marshall Bridge Bridge \$ 1,996,340 \$ 245,520 \$ 52,260 \$ 297,780 \$ 1,698,500	1801238	SR 10 Sidewalks from School St to N. Lakeshore Dr	Culver	Marshall	Bike/Ped Facilities	TAP	\$	201,742	\$	58,258	\$ 208,606	\$ 266,864	\$ -
Drive	1801239	West Jefferson Streetscape Improvements	Culver	Marshall		TAP	\$	668,869	\$	103,531	\$ 559,034	\$ 662,565	\$ 6,304
Cass Culver Marshall Bike/Ped Facilities IAP \$ 320,000 \$ - \$ 89,980 \$ 89,980 \$ 230,000 \$ 1.592161 Countywide Bridge Inspection and Inventory Program for Cycle Years 2018-2021 Marshall County Marshall County Marshall Bridge Bridge \$ 1,996,340 \$ 245,520 \$ 52,260 \$ 297,780 \$ 1,698,500 \$ 1,000 \$	1801120		Culver	Marshall	Bike/Ped Facilities	ТАР	\$	1,078,257	\$	177,743	\$ 66,212	\$ 243,955	\$ 834,302
1592161 Program for Cycle Years 2018-2021 County Marshall Bridge S18G Grp IV \$ 247,765 \$ 240,058 \$ 75,841 \$ 315,899 \$ 1600931 Bridge 73 carrying King Rd over the Yellow River County Marshall County Bridge Bridge \$ 1,996,340 \$ 245,520 \$ 52,260 \$ 297,780 \$ 1,698,500 \$ 1,0	2001807		Culver	Marshall	Bike/Ped Facilities	TAP	\$	320,000	\$	-	\$ 89,980	\$ 89,980	\$ 230,020
1600931 River County Marshall Bridge Bridge \$ 1,996,340 \$ 245,520 \$ 52,260 \$ 297,780 \$ 1,698,5	1592161	, , , , ,		Marshall	Bridge	STBG Grp IV	\$	247,765	\$	240,058	\$ 75,841	\$ 315,899	\$ -
1702838 Marshall Bridge STRG Grn IV S 3.677.240 S 225.681 S 48.000 S 273.681 S 3.403.5	1600931			Marshall	Bridge	Bridge	\$	1,996,340	\$	245,520	\$ 52,260	\$ 297,780	\$ 1,698,560
	1702838			Marshall	Bridge	STBG Grp IV	\$	3,677,240	\$	225,681	\$ 48,000	\$ 273,681	\$ 3,403,559

Local Public Agency Obligated Projects State Fiscal Year 2021

DES#	Project Description / Location	Sponsor	County	Project Type	Funding Type	Fed	erally Programmed	Pr	reviously Obligated	S	Y 2021 Obligated	Total Obligation	Unc	bligated Balance
1702839	Marshall County Bridge #87: 11th Road over Yellow River	Marshall County	Marshall	Bridge	STBG Grp IV	\$	1,806,281	\$	229,960	\$	48,000	\$ 277,960	\$	1,528,321
1902820	Marshall County Bridge #232: Randolph Dr over Yellow River	Marshall County	Marshall	Bridge	STBG Grp IV	\$	2,742,880	\$	-	\$	283,040	\$ 283,040	\$	2,459,840
1600926	Hoham Drive starting at N Michigan Street to 400' W of Western Avenue	Plymouth	Marshall	Local Road	STBG Grp III	\$	2,820,410	\$	289,044	\$	505,412	\$ 794,456	\$	2,025,954
1702837	East LaPorte Street Footbridge over the Yellow River	Plymouth	Marshall	Bike/Ped Facilities	TAP	\$	1,350,890	\$	286,360	\$	23,360	\$ 309,720	\$	1,041,170
1592436	Potato Creek Trail - Stellar Community	North Liberty	St. Joseph	Bike/Ped Facilities	TAP	\$	1,535,440	\$	399,080	\$	904,302	\$ 1,303,382	\$	232,058
1401810	Coal Line Trail Phase 1 from Lincolnway W to Riverside Dr	South Bend	St. Joseph	Bike/Ped Facilities	CMAQ	\$	1,872,000	\$	455,540	\$	1,461,041	\$ 1,916,581	\$	-
1902178	Olive St from Indiana Ct to Tucker Dr. Phase II	South Bend	St. Joseph	Local Road	STBG Grp1	\$	950,000	\$	-	\$	76,000	\$ 76,000	\$	874,000
1593056	Countywide Bridge Inspection and Inventory Program for Cycle Years 2020-2023	St. Joseph County	St. Joseph	Bridge	Bridge	\$	891,135	\$	-	\$	121,372	\$ 121,372	\$	769,763
1400639	Douglas from Ivy to SR 23 including intersection at Ironwood	St. Joseph County	St. Joseph	Local Road	STBG Grp1	\$	13,810,000	\$	3,180,000	\$	10,367,925	\$ 13,547,925	\$	262,075
1702152	Douglas Road over Juday Creek Bridge #191	St. Joseph County	St. Joseph	Bridge	STBG Grp I	\$	990,000	\$	-	\$	846,463	\$ 846,463	\$	143,537
1702153	Ironwood Road over Juday Creek Bridge #192	St. Joseph County	St. Joseph	Bridge	STBG Grp I	\$	1,080,000	\$	-	\$	842,707	\$ 842,707	\$	237,293
1702832	Pierce Road from US 31 to Miami Hwy	St. Joseph County	St. Joseph	Local Road	STBG Grp IV	\$	5,780,800	\$	921,780	\$	153,600	\$ 1,075,380	\$	4,705,420
2000783	NS RR - S Franklin, W Main, S Elder, S Vernon (Mentone, Mishawaka, South Bend)	Various	Various	Safety	Section 130	\$	1,224,000	\$	-	\$	1,676,541	\$ 1,676,541	\$	-

DES#	Project Description / Location	Sponsor	County	INDOT Project Category	Fund Type	Federal Programmed	SFY 2021 Obligated	Previous Obligations	Total Obligation	Unobligated Balance
1800923	SR 331, I-80/90 (Toll Road) Ramps to SR 23	INDOT	St. Joseph	HMA Overlay, Preventive Maintenance	ST STBG	\$ 469,311	\$ 257,278	\$ -	\$ 257,278	\$ 212,033
1800924	SR 23, 0.15 mi N of US 6 (Tyler St) to 0.42 mi S of SR 4 (Pine St)	INDOT	St. Joseph	HMA Overlay, Preventive Maintenance	ST STBG	\$ 1,233,568	\$ 939,832	\$ -	\$ 939,832	\$ 293,736
1401583	US 31, Muck Trestle - Peak Area "A", NB, 3 mi S of SR 4	INDOT	St. Joseph	Bridge Thin Deck Overlay	NHPP	\$ 163,893	\$ 155,336	\$ -	\$ 155,336	\$ 8,557
1401584	US 31, Muck Trestle - Peat Area "B", SB, 2.8 mi S of SR 4	INDOT	St. Joseph	Bridge Thin Deck Overlay	NHPP	\$ 122,552	\$ 160,646	\$ -	\$ 160,646	\$ -
1600391	US 31, NB at Peart Area "B", 3.86 mi S of SR 4	INDOT	St. Joseph	Repairs to Approach Slab	Bridge	\$ 171,004	\$ 394,825	\$ 70,720	\$ 465,545	\$ -
1600392	US 31, SB at Peat Area "B", 3.86 mi S of SR 4	INDOT	St. Joseph	Repairs to Approach Slab	Bridge	\$ 171,004	\$ 397,435	\$ 30,720	\$ 428,155	\$ -
1700707	US 31, Muck Trestle - Peat Area "B", NB, 3.67 mi S of SR 4	INDOT	St. Joseph	Bridge Thin Deck Overlay	Bridge	\$ 171,004	\$ 93,113	\$ -	\$ 93,113	\$ 77,891
1700708	US 31, Muck Trestle - Peat Area "A", SB, 3.67 mi S of SR 4	INDOT	St. Joseph	Bridge Thin Deck Overlay	Bridge	\$ 131,034	\$ 97,207	\$ -	\$ 97,207	\$ 33,826
1700302	US 20/31 over SR 2, 2.35 mi E of US 31	INDOT	St. Joseph	Bridge Painting	Bridge	\$ 638,002	\$ 401,858	\$ 23,640	\$ 425,498	\$ 212,504
1702600	US 20, 6.12 mi E of US 31, US 20 EB/SR331 NB @ SR 331 (Elm/Capital) NB/SB	INDOT	St. Joseph	Bridge Deck Overlay	Bridge	\$ 914,090	\$ 1,132,967	\$ -	\$ 1,132,967	\$ -
1702601	US 20, 6.12 mi E of US 31, US 20 WB @ SR 331 (Elm/Capital) NB/SB	INDOT	St. Joseph	Bridge Deck Overlay	Bridge	\$ 783,978	\$ 592,982	\$ -	\$ 592,982	\$ 190,996
1702602	US 20, 6.12 mi E of US 31, US 20 WB On-Ramp @ SR 331 (Elm/Capital) NB/SB	INDOT	St. Joseph	Bridge Deck Overlay	Bridge	\$ 705,580	\$ 430,452	\$ -	\$ 430,452	\$ 275,128
1800621	US 20 @ Ironwood Rd (& Ramps) 1.88 mi E of US 31	INDOT	St. Joseph	Bridge Painting	Bridge	\$ 1,583,119	\$ 596,492	\$ -	\$ 596,492	\$ 986,627
1800637	US 20, EB/SR 331 NB @ SR 331 (Elm/Capital) NB/SB, 6.12 mi E of US 31	INDOT	St. Joseph	Bridge Painting	Bridge	\$ 588,102	\$ 202,334	\$ -	\$ 202,334	\$ 385,767
1800638	US 20, WB @ SR 331 (Elm/Capital) NB/SB, 6.12 mi E of US 31	INDOT	St. Joseph	Bridge Painting	Bridge	\$ 413,784	\$ 92,179	\$ -	\$ 92,179	\$ 321,605
1800780	US 20, WB On-Ramp @ SR 331 (Elm/Capital) NB/SB, 6.12 mi E of US 31	INDOT	St. Joseph	Bridge Painting	Bridge	\$ 599,215	\$ 64,661	\$ -	\$ 64,661	\$ 534,554
1800787	SR 23, @ US 20/31 EB/WB, 3.07 mi S of SR 933	INDOT	St. Joseph	Bridge Thin Deck Overlay	Bridge	\$ 414,664	\$ 174,758	\$ -	\$ 174,758	\$ 239,906
1800796	US 31, NB @ Main St, 1 mi S of US 20	INDOT	St. Joseph	Bridge Thin Deck Overlay	Bridge	\$ 163,098	\$ 37,938	\$ -	\$ 37,938	\$ 125,160
1800797	US 31, SB @ Main St, 1 mi S of US 20	INDOT	St. Joseph	Bridge Thin Deck Overlay	Bridge	\$ 163,098	\$ 40,440	\$ -	\$ 40,440	\$ 122,658
1800798	US 31, NB NE Ramp @ Main St, 1 mi S of US 20	INDOT	St. Joseph	Bridge Thin Deck Overlay	Bridge	\$ 145,930	\$ 32,450	\$ -	\$ 32,450	\$ 113,479
1800799	US 31, SB NW Ramp @ Main St, 1 mi S of US 20	INDOT	St. Joseph	Bridge Thin Deck Overlay	Bridge	\$ 154,514	\$ 34,861	\$ -	\$ 34,861	\$ 119,653
1800800	US 31, NB/SB @ Kern Rd 1.1 mi S of US 20	INDOT	St. Joseph	Bridge Thin Deck Overlay	Bridge	\$ 652,391	\$ 885,799	\$ -	\$ 885,799	\$ -
1800829	US 31, Kenilworth Rd @ US 31 NB/SB, 3.85 mi N of US 6	INDOT	St. Joseph	Bridge Thin Deck Overlay	Bridge	\$ 428,890	\$ 58,401	\$ -	\$ 58,401	\$ 370,489
1700367	US 20, 0.5 mi E of SR 23	INDOT	St. Joseph	Small Structure Pipe Lining	Bridge	\$ 111,066	\$ 149,788	\$ 81,040	\$ 230,828	\$ -
1800853	SR 23 @ Juday Creek, 0.90 mi S of I-90	INDOT	St. Joseph	Replace Superstructure	ST STBG	\$ 1,602,164	\$ 67,584	\$ -	\$ 67,584	\$ 1,534,580
1800854	SR 933 @ Juday Creek, 0.03 mi S of I-90	INDOT	St. Joseph	Replace Superstructure	ST STBG	\$ 873,223	\$ 857,980	\$ -	\$ 857,980	\$ 15,243

DES#	Project Description / Location	Sponsor	County	INDOT Project Category	Fund Type	ı	Federal Programmed	SFY 2021 Obligated	Previous Obligations	Total Obligation	Unobligated Balance
1800925	SR 4, 0.48 mi W of SR 23 (N. Liberty WCL) to 0.34 mi E of SR 23 (N. Liberty ECL)	INDOT	St. Joseph	HMA Overlay, Preventive Maintenance	ST STBG	\$	398,327	\$ 896,894	\$ 55,170	\$ 952,064	\$ -
1800926	SR 23, SR 933 to 2.31 mi N of SR 933 (Edison Rd)	INDOT	St. Joseph	HMA Overlay, Preventive Maintenance	ST STBG	\$	971,734	\$ 2,696,841	\$ 63,000	\$ 2,759,841	\$ -
1700018	SR 931, from 4.4 mi S of SR 4 (St. Joseph County Line) to 4.4 mi N of SR 4 (South Bend Corp Limit)	INDOT	St. Joseph	HMA Overlay, Minor Structural	ST STBG	\$	7,863,926	\$ 27,600	\$ 334,500	\$ 362,100	\$ 7,501,826
1703031	SR 931, 1.84 mi N of SR 4	INDOT	St. Joseph	Small Structure Replacement	Bridge	\$	532,929	\$ -	\$ 205,175	\$ 205,175	\$ 327,754
1800593	US 20, Bridge for CR 1 over US 20, 2.16 mi West of SR 19	INDOT	Elkhart	Bridge Painting	NHPP	\$	326,068	\$ 99,358	\$ -	\$ 99,358	\$ 226,710
1800549	SR 19, from 0.32 mi N of US 20 to 2.61 mi N of US 20 (Lusher)	INDOT	Elkhart	Concrete Pavement Restoration (CPR)	NHPP	\$	1,969,884	\$ 1,770,852	\$ 59,400	\$ 1,830,252	\$ 139,632
1600415	SR 120, Structure carries Sheep Creek, 3.10 mi W of SR 15	INDOT	Elkhart	Small Structure Replacement	ST STBG	\$	555,256	\$ 354,569	\$ 79,182	\$ 433,751	\$ 121,505
1800612	SR 120, Bridge Over Little Elkhart River, 1.04 mi E of SR 15	INDOT	Elkhart	Bridge Thin Deck Overlay	ST STBG	\$	528,464	\$ 103,517	\$ 17,993	\$ 121,510	\$ 406,954
1901319	SR 19, Bridge NB over I-90 EB/WB, 9.15 mi N of US 20	INDOT	Elkhart	Repair or Replace Joints	NHPP	\$	79,547	\$ 31,027	\$ -	\$ 31,027	\$ 48,520
1901320	SR 19, Bridge SB over I-90 EB/WB, 9.15 mi N of US 20	INDOT	Elkhart	Repair or Replace Joints	NHPP	\$	51,508	\$ 24,430	\$ -	\$ 24,430	\$ 27,078
1901352	US 20, EB Bridge over Baugo Creek, 0.81 W of SR 19	INDOT	Elkhart	Repair or Replace Joints	NHPP	\$	71,126	\$ 25,090	\$ -	\$ 25,090	\$ 46,036
1901353	US 20, CR 7 Bridge over US 20 EB/WB, 0.99 E of SR 19	INDOT	Elkhart	Repair or Replace Joints	NHPP	\$	55,550	\$ 25,445	\$ -	\$ 25,445	\$ 30,105
1901354	US 20, EB Bridge over CR 9, 2.06 E of SR 19	INDOT	Elkhart	Repairs to Approach Slab	NHPP	\$	96,939	\$ 55,138	\$ -	\$ 55,138	\$ 41,801
1901355	US 20, WB Bridge over CR 9, 2.06 E of SR 19	INDOT	Elkhart	Repairs to Approach Slab	NHPP	\$	80,928	\$ 42,088	\$ -	\$ 42,088	\$ 38,840
1800608	US 33, Bridge over Dry Run, 1.18 mi N of SR 13	INDOT	Elkhart	Bridge Deck Overlay	NHPP	\$	346,440	\$ 97,068	\$ 62,745	\$ 159,813	\$ 186,627
1800616	US 6, Bridge over Turkey Creek, 1.01 mi W of SR 15	INDOT	Elkhart	Bridge Deck Overlay	ST STBG	\$	1,807,389	\$ 635,422	\$ 62,775	\$ 698,197	\$ 1,109,192
1383621	SR 13, McAllister Ditch, 7.38 mi N of US 33	INDOT	Elkhart	Small Structure Replacement	ST STBG	\$	865,148	\$ 267,195	\$ -	\$ 267,195	\$ 597,953
1600978	SR 13, from US 33 to SR 4	INDOT	Elkhart	HMA Overlay, Minor Structural	ST STBG	\$	3,435,997	\$ 3,982,631	\$ 133,784	\$ 4,116,415	\$ -
1802043	US 20, from SR 15 to 4.14 mi E of SR 15 (CR 35)	INDOT	Elkhart	Demolition, Remove Buildings, Foundations	NHPP	\$	564,054	\$ 559,306	\$ -	\$ 559,306	\$ 4,748
1802045	US 20, from SR 15 to 4.14 mi E of SR 15 (CR 35)	INDOT	Elkhart	Roadside Maintenance, Tree Removal/Trimming	NHPP	\$	98,906	\$ 278,093	\$ -	\$ 278,093	\$ -
1601008	SR 19, from 5.53 mi S of US 6 (CR 900N) to 0.49 mi N of US 6 (Berlin Court Ditch)	INDOT	Elkhart	HMA Overlay, Minor Structural	NHPP	\$	3,137,647	\$ 2,289,660	\$ 16,000	\$ 2,305,660	\$ 831,987
1701372	US 6, from 1.64 mi W of SR 19 to 0.12 mi E of SR 15	INDOT	Elkhart	HMA Overlay, Preventive Maintenance	ST STBG	\$	3,130,412	\$ 2,835,708	\$ 106,651	\$ 2,942,359	\$ 188,053
1802788	ADA Sidewalk Ramp Construction at Various Locations	INDOT	Elkhart	ADA Sidewalk Ramp Construction	ST STBG	\$	380,432	\$ -	\$ -	\$ -	\$ 380,432
1701537	SR 17, from SR 14 to SR 10	INDOT	Marshall	HMA Overlay, Preventive Maintenance	ST STBG	\$	2,947,843	\$ 2,625,735	\$ -	\$ 2,625,735	\$ 322,108
1900812	SR 17, at Yellow River, 1.22 mi S of SR 8	INDOT	Marshall	Repair or Replace Joints	ST STBG	\$	122,913	\$ 41,783	\$ -	\$ 41,783	\$ 81,130

DES#	Project Description / Location	Sponsor	County	INDOT Project Category	Fund Type	ı	ederal Programmed	SFY 2021 Obligated	Previous Obligations	Total Obligation	Unobligated Balance
1800689	US 31, NB @ CSX Railroad, 0.63 mi N of US 6	INDOT	Marshall	Bridge Thin Deck Overlay	NHPP	\$	2,074,432	\$ 1,074,183	\$ -	\$ 1,074,183	\$ 1,000,249
1800699	US 31, SB @ CSX Railroad, 0.63 mi N of US 6	INDOT	Marshall	Bridge Thin Deck Overlay	Bridge	\$	178,224	\$ 188,057	\$ -	\$ 188,057	\$ -
1800700	US 31, NB @ US 6, 6.76 mi N of US 30	INDOT	Marshall	Bridge Thin Deck Overlay	Bridge	\$	193,789	\$ 66,661	\$ -	\$ 66,661	\$ 127,128
1800701	US 31, SB @ US 6, 6.76 mi N of US 30	INDOT	Marshall	Bridge Thin Deck Overlay	Bridge	\$	193,789	\$ 61,861	\$ -	\$ 61,861	\$ 131,928
1800702	US 31, NB @ Lehman Ditch, 0.77 mi N of US 6	INDOT	Marshall	Bridge Thin Deck Overlay	Bridge	\$	214,703	\$ 196,026	\$ -	\$ 196,026	\$ 18,677
1800703	US 31, SB @ Lehman Ditch, 0.77 mi N of US 6	INDOT	Marshall	Bridge Thin Deck Overlay	Bridge	\$	206,115	\$ 195,315	\$ -	\$ 195,315	\$ 10,800
1800819	US 31, NB @ West 3a Rd, 1.30 mi S of US 6	INDOT	Marshall	Bridge Thin Deck Overlay	Bridge	\$	143,608	\$ 48,670	\$ -	\$ 48,670	\$ 94,938
1800820	US 31, SB @ West 3a Rd, 1.30 mi S of US 6	INDOT	Marshall	Bridge Thin Deck Overlay	Bridge	\$	143,608	\$ 52,205	\$ -	\$ 52,205	\$ 91,403
1800821	US 31, NB @ Elmer Seltenright Ditch, 0.90 mi S of US 6	INDOT	Marshall	Bridge Thin Deck Overlay	Bridge	\$	154,887	\$ 203,530	\$ -	\$ 203,530	\$ -
1800822	US 31, SB @ Elmer Seltenright Ditch, 0.90 mi S of US 6	INDOT	Marshall	Bridge Thin Deck Overlay	Bridge	\$	147,486	\$ 193,518	\$ -	\$ 193,518	\$ -
1800823	US 31, 7th Rd @ US 31 NB/SB, 2 mi N of US 30	INDOT	Marshall	Bridge Thin Deck Overlay	Bridge	\$	283,218	\$ 106,120	\$ -	\$ 106,120	\$ 177,098
1800825	US 31, NB @ Baker Ditch, 3.05 mi S of US 6	INDOT	Marshall	Bridge Thin Deck Overlay	Bridge	\$	145,900	\$ 22,651	\$ -	\$ 22,651	\$ 123,249
1800826	US 31, SB @ Baker Ditch, 3.05 mi S of US 6	INDOT	Marshall	Bridge Thin Deck Overlay	Bridge	\$	145,900	\$ 24,171	\$ -	\$ 24,171	\$ 121,729
1800831	US 31, NB @ unt Elmer Seltenright Ditch, 1.83 mi S of US 6	INDOT	Marshall	Bridge Thin Deck Overlay	Bridge	\$	276,776	\$ 35,645	\$ -	\$ 35,645	\$ 241,131
1800832	US 31, SB @ unt Elmer Seltenright Ditch, 1.83 mi S of US 6	INDOT	Marshall	Bridge Thin Deck Overlay	Bridge	\$	276,776	\$ 35,645	\$ -	\$ 35,645	\$ 241,131
1701105	US 6, at SR 331, 1.74 mi W of SR 106	INDOT	Marshall	Bridge Painting	Bridge	\$	419,428	\$ 147,629	\$ -	\$ 147,629	\$ 271,799
1800830	US 6, @ SR 331, 1.74 mi W of SR 106 (E Jct)	INDOT	Marshall	Bridge Deck Overlay	Bridge	\$	1,114,594	\$ 386,858	\$ -	\$ 386,858	\$ 727,736
1800928	SR 331, from US 30 to SR 106 (S Jct)	INDOT	Marshall	HMA Overlay, Preventive Maintenance	ST STBG	\$	4,006,422	\$ 1,515,032	\$ -	\$ 1,515,032	\$ 2,491,390
1701598	Signals on Various Routes within the Counties of Marshall, Pulaski, and Cass	INDOT	Marshall	Traffic Signals Modernization	Multiple	\$	1,155,483	\$ -	\$ 22,000	\$ 22,000	\$ 1,133,483
1600359	US 30, from 3.33 mi E of SR 23 (Union Rd) to SR 17	INDOT	Marshall	HMA Overlay, Preventive Maintenance	NHS	\$	3,221,713	\$ 5,802,381	\$ -	\$ 5,802,381	\$ -
1800788	US 31, NB @ US 30 EB/WB, 7.83 mi N of SR 10	INDOT	Marshall	Bridge Thin Deck Overlay	Bridge	\$	241,588	\$ 482,751	\$ -	\$ 482,751	\$ -
1800789	US 31, SB @ US 30 EB/WB, 7.83 mi N of SR 10	INDOT	Marshall	Bridge Thin Deck Overlay	Bridge	\$	241,588	\$ 475,161	\$ -	\$ 475,161	\$ -
1800839	US 30, EB @ Yellow River, Farm Rd, 0.52 mi W of US 31	INDOT	Marshall	Bridge Deck Overlay	Bridge	\$	1,082,895	\$ 452,480	\$ -	\$ 452,480	\$ 630,415
1800840	US 30, WB @ Yellow River, Farm Rd, 0.52 mi W of US 31	INDOT	Marshall	Bridge Deck Overlay	Bridge	\$	1,075,992	\$ 457,017	\$ -	\$ 457,017	\$ 618,975
2000996	US 6 over Yellow River, 1.13 W SR 331	INDOT	Marshall	Bridge Thin Deck Overlay	Bridge	\$	33,840	\$ -	\$ -	\$ -	\$ 33,840

DES#	Project Description / Location	Sponsor	County	INDOT Project Category	Fund Type	Federal Programmed	SFY 2021 Obligated	Previous Obligat	ons	Total Obligation	Unc	obligated Balance
1600414	SR 15, Over Lones Ditch, 0.05 mi N of US 30	INDOT	Kosciusko	Small Structure Pipe Lining	NHPP	\$ 309,287	\$ 191,399	\$:	191,399	\$	117,888
1601007	SR 19, from 0.43 mi N of SR 25 (N Lmt Mentone) to 0.77 mi S of US 30 (S Lmt Etna Green)	INDOT	Kosciusko	HMA Overlay, Minor Structural	NHPP	\$ 1,848,715	\$ 1,328,199	\$		\$ 1,328,199	\$	520,516
1601012	US 30, From SR 19 to 3 mi E of SR 15 (Center St)	INDOT	Kosciusko	HMA Overlay, Minor Structural	NHPP	\$ 14,128,632	\$ 363,628	\$;	363,628	\$	13,765,004
1600432	SR 13, Over Plunge Creek, 0.60 mi S of SR 14	INDOT	Kosciusko	Bridge Replacement, Other Construction	Bridge	\$ 1,220,397	\$ 1,039,547	\$ 7,5	90 :	\$ 1,047,137	\$	173,260
1600468	SR 15, Over Eagle Creek, 0.35 mi S of SR 25	INDOT	Kosciukso	Bridge Replacement, Other Construction	Bridge	\$ 1,754,384	\$ 941,304	\$ 6,0	00 :	\$ 947,304	\$	807,080
1383627	SR 15, unt to Walnut Creek, 7.58 mi N of SR 14	INDOT	Kosciukso	Small Structure Replacement	NHPP	\$ 1,118,626	\$ 459,660	\$ 160,5	00 :	620,160	\$	498,466
1600998	SR 15, from 0.70 mi N of SR 14 (N limit Silver Lake) to 1.97 mi S of US 30	INDOT	Kosciusko	HMA Overlay Minor Structural	NHPP	\$ 4,430,494	\$ 3,690,975	\$;	3,690,975	\$	739,519
1383626	SR 14, 0.10 miles W. of SR 15, Carries Branch of Silver Creek	INDOT	Kosciusko	Small Structure Replacement	ST STBG	\$ 155,528	\$ 9,000	\$,	9,000	\$	146,528
1383237	US 33, 9.42 miles N of SR 13 at CR 36/College Ave	INDOT	Elkhart	Other Intersection Improvement	NHPP	\$ 1,488,164	\$ 7,000	\$ 1,708,1	29 :	1,715,129	\$	-
1383328	US 31, from I-80 Toll Road to the Michigan State Line	INDOT	St. Joseph	Road Reconstruction (3R/4R Standards)	NHPP	\$ 2,588,000	\$ 89,400	\$ 93,0	80 :	\$ 182,480	\$	2,405,520
1801148	SR 15, Over NS RR/Rock Run Creek, 0.10 Miles North of US 33	INDOT	Elkhart	Repair Or Replace Joints	NHPP	\$ 63,324	\$ 15,505	\$ 53,5	83 :	69,088	\$	-
1296369	SR 331, Bridge over Tippecanoe River, 1.83 miles S of SR 10	INDOT	Marshall	Bridge Painting	Bridge	\$ 489,630	\$ 101,357	\$;	\$ 101,357	\$	388,273
1383730	SR 331, Bridge over Tippecanoe River, 1.83 miles S of SR 10	INDOT	Marshall	Bridge Deck Overlay	Bridge	\$ 1,816,101	\$ 1,079,744	\$;	\$ 1,079,744	\$	736,357
1800874	SR 4, @ Bunch Ditch, 0.16 mi E of NEW US 31	INDOT	St. Joseph	Bridge Thin Deck Overlay	Bridge	\$ 71,349	\$ 44,030	\$ 55,8	40 :	\$ 99,870	\$	-
1801095	SR 4, Over Shideler Hoffman Ditch, 0.20mi W Jct of US 31	INDOT	St. Joseph	Bridge Thin Deck Overlay	Bridge	\$ 88,922	\$ 45,350	\$ 55,8	40 :	\$ 101,190	\$	-
1801184	US 31, TYLER RD @. US 31 NB/SB, 1.90mi N of US 6	INDOT	Marshall	Bridge Thin Deck Overlay	Bridge	\$ 167,755	\$ 157,115	\$;	\$ 157,115	\$	10,640
1801185	US 31, CR WEST 4A @. US 31 NB/SB, 2.51mi S of US 6	INDOT	Marshall	Bridge Thin Deck Overlay	Bridge	\$ 177,820	\$ 136,798	\$;	136,798	\$	41,022
1600420	US 20, Over Rowe-Eden Ditch, 1.25 miles E of SR 13	INDOT	Elkhart	Bridge Replacement, Other Construction	NHPP	\$ 268,000	\$ 35,400	\$ 20,6	55 :	\$ 56,055	\$	211,945
1600421	US 20, Over Little Elkhart River, 1.80 miles E of SR 13	INDOT	Elkhart	Bridge Replacement, Other Construction	NHPP	\$ 268,000	\$ 19,120	\$ 20,5	20 :	39,640	\$	228,360
1600517	US 20, from SR 15 to 4.14 mi E of SR 15 (CR 35)	INDOT	Elkhart	Added Travel Lanes	NHPP	\$ 30,492,209	\$ 906,800	\$ 847,5	23 :	1,754,323	\$	28,737,886
1600518	SR 15, 5.73 miles N of US 6 (at CR 42 N Jct)	INDOT	Elkhart	Auxiliary Lane Construction	ST STBG	\$ 144,000	\$ 9,000	\$ 16,5	15 :	\$ 25,515	\$	118,485
1602099	SR 119, Over Elkhart River, 0.36 miles W of SR 15	INDOT	Elkhart	Bridge Replacement, Other Construction	ST STBG	\$ 328,000	\$ 9,000	\$ 22,8	60 :	31,860	\$	296,140
1700129	SR 15 at CR 142, 4.64 miles N of US 6	INDOT	Elkhart	Intersect. Improv. W/ Added Turn Lanes	ST STBG	\$ 136,000	\$ 104,929	\$ 20,6	55 :	125,584	\$	10,416
1800039	SR 15, 1.03 miles S of US 20 (at CR 18)	INDOT	Elkhart	Intersect. Improv. W/ Added Turn Lanes	ST STBG	\$ 1,138,660	\$ 28,750	\$ 193,7	40	\$ 222,490	\$	916,170

DES#	Project Description / Location	Sponsor	County	INDOT Project Category	Fund Type	Federal Programmed	SFY 2021 Obligated	Previous Obligations	Total Obligation	Unobligated Balance
1800057	SR 19, Over Christiana Creek, 2.43 Miles South of I-90	INDOT	Elkhart	Replace Superstructure	NHPP	\$ 3,915,316	\$ 206,080	\$ -	\$ 206,080	\$ 3,709,236
1800617	SR 15, Bridge Over Little Elkhart River, 0.11 Miles North of SR 120 East Jct.	INDOT	Elkhart	Bridge Deck Overlay	ST STBG	\$ 495,860	\$ 509,788	\$ 78,921	\$ 588,709	\$ -
1900073	SR 13, 0.90 Miles South of US 6, Carries UNT of Turkey Creek	INDOT	Elkhart	Small Structure Replacement	ST STBG	\$ 128,000	\$ 188,000	\$ -	\$ 188,000	\$ -
1900095	US 20 from 2.13 miles W of SR 13 (CR 35) to SR 13	INDOT	Elkhart	Added Travel Lanes	NHPP	\$ 3,200,000	\$ 203,100	\$ 1,577,900	\$ 1,781,000	\$ 1,419,000
1900229	US 20, Carries Stutz Ditch, 0.87 miles east of SR 13	INDOT	Elkhart	Small Structure Replacement	NHPP	\$ 116,000	\$ 179,600	\$ -	\$ 179,600	\$ -
1902645	SR 120, from 0.86 mi West of SR 15 - West JCT, to 0.41 Miles East of SR 15 - East JCT	INDOT	Elkhart	Pavement Replacement	ST STBG	\$ 27,200	\$ 796,250	\$ -	\$ 796,250	\$ -
1902893	US 20, 2 Locations on US 20 in Elkhart County between RP's 90+14 and 112+11	INDOT	Elkhart	Small Structures & Drains Construction	NHPP	\$ 304,555	\$ 31,260	\$ -	\$ 31,260	\$ 273,295
2000275	US 20, CR 1 over US 20 EB/WB, 2.16 miles W of SR 19	INDOT	Elkhart	Substructure Repair And Rehabilitation	NHPP	\$ 13,000	\$ 51,100	\$ -	\$ 51,100	\$ -
2000950	SR 15, Bridge over Elkhart River, 3.36 miles S of SR 119	INDOT	Elkhart	Bridge Deck Overlay	ST STBG	\$ 220,000	\$ 160,400	\$ -	\$ 160,400	\$ 59,600
2000959	US 20, EB Bridge over Baugo Creek, 0.81 miles W of SR 19	INDOT	Elkhart	Bridge Deck Overlay	NHPP	\$ 243,000	\$ 185,600	\$ -	\$ 185,600	\$ 57,400
1600210	SR 15, 1.97 mi s of US 30 to 0.50 mi s of US 30	INDOT	Kosciusko	Concrete Pavement Restoration (CPR)	NHPP	\$ 138,608	\$ 1,457	\$ 3,000	\$ 4,457	\$ 134,151
1601969	SR 13, 2.88 miles S of US 6, carrying unnamed tributary of Skinner Ditch	INDOT	Kosciusko	Small Structure Pipe Lining	ST STBG	\$ 8,000	\$ 4,000	\$ -	\$ 4,000	\$ 4,000
1701383	SR 14, Carrying Joseph Metzger Ditch, 4.00 miles E of SR 15	INDOT	Kosciusko	Small Structure Replacement	ST STBG	\$ 12,000	\$ 8,000	\$ -	\$ 8,000	\$ 4,000
1701528	US 30, SR 17 to SR 19	INDOT	Kosciusko	HMA Overlay, Preventive Maintenance	NHPP	\$ 4,795,605	\$ 239,200	\$ -	\$ 239,200	\$ 4,556,405
1801808	US 30 at SR 19	INDOT	Kosciusko	Other Intersection Improvement	NHPP	\$ 128,000	\$ 56,500	\$ -	\$ 56,500	\$ 71,500
1901482	SR 15, Bridge over NS RR [CHICAGO], 04.02 North of SR 14.	INDOT	Kosciusko	Bridge Thin Deck Overlay	ST STBG	\$ 304,555	\$ 6,000	\$ -	\$ 6,000	\$ 298,555
2000593	US 30, Bridge over Deeds Creek, EB, 0.96 miles E of SR 15.	INDOT	Kosciusko	Bridge Thin Deck Overlay	NHPP	\$ 37,600	\$ 84,400	\$ -	\$ 84,400	\$ -
2000910	SR 19, Bridge over Tippecanoe River, 0.28 miles S of SR 10.	INDOT	Kosciusko	Bridge Thin Deck Overlay	ST STBG	\$ 55,000	\$ 63,250	\$ -	\$ 63,250	\$ -
1700303	US 31, NBL over Yellow River, 0.88 mi N of US 30	INDOT	Marshall	Bridge Painting	Bridge	\$ 287,442	\$ 256,002	\$ -	\$ 256,002	\$ 31,440
1700304	US 31, SBL over Yellow River, 0.88mi N of US 30	INDOT	Marshall	Bridge Painting	Bridge	\$ 287,442	\$ 109,089	\$ -	\$ 109,089	\$ 178,353
1700331	US 31, 1.35 mi N of SR 110	INDOT	Marshall	Small Structure Replacement	Bridge	\$ 521,665	\$ 1,348,441	\$ -	\$ 1,348,441	\$ -
1702081	SR 331, 0.78 mi E of SR 17	INDOT	Marshall	Small Structure Replacement	Bridge	\$ 179,260	\$ 12,220	\$ -	\$ 12,220	\$ 167,040
1703033	SR 10, 0.04mi W JCT of SR 117	INDOT	Marshall	Small Structure Replacement	ST STBG	\$ 156,000	\$ 288,800	\$ -	\$ 288,800	\$ -
1802051	US 31 At SR 10	INDOT	Marshall	New Interchange Construction	NHS	\$ 2,400,000	\$ 106,220	\$ 394,500	\$ 500,720	\$ 1,899,280
1900005	SR 10 at Deer Creek, 02.39mi W of SR 331	INDOT	Marshall	Bridge Replacement	ST STBG	\$ 142,000	\$ 292,970	\$ -	\$ 292,970	\$ -

DES#	Project Description / Location	Sponsor	County	INDOT Project Category	Fund Type	Federal Programmed	SFY 2021 Obligated	Previous Obligation	s Total Obligation	Ur	nobligated Balance
1900033	US 6 at CSX RR, 0.38mi E of SR 106	INDOT	Marshall	Replace Superstructure	NHS	\$ 332,000	\$ 273,100	\$ -	\$ 273,100	\$	58,900
1901403	US 31, NB at CFE RR, 2 CO Roads, 1.19mi S of US 30	INDOT	Marshall	Bridge Painting	Bridge	\$ 54,000	\$ 20,000	\$ -	\$ 20,000	\$	34,000
1901816	US 31, NB At Elkhart Western Railroad	INDOT	Marshall	New Bridge Construction	NHS	\$ 4,000,000	\$ 1,023,135	\$ -	\$ 1,023,135	\$	2,976,865
2000059	US 6 over STOCK DITCH, 00.50 W SR 106 (W. Jct.)	INDOT	Marshall	Bridge Deck Overlay	Bridge	\$ 47,520	\$ 154,900	\$ -	\$ 154,900	\$	-
2000101	US 31 PLYM/GOSHEN TRAIL@US 31 SB/NB, 01.32 N US 30	INDOT	Marshall	Bridge Thin Deck Overlay	Bridge	\$ 120,000	\$ 78,000	\$ -	\$ 78,000	\$	42,000
2000109	US 31, W 6TH RD@US 31 SB/NB, 03.07 N US 30	INDOT	Marshall	Bridge Thin Deck Overlay	Bridge	\$ 24,000	\$ 78,000	\$ -	\$ 78,000	\$	-
2000501	US 6, W. Jct of SR 106 to E. Jct of SR 106	INDOT	Marshall	HMA Overlay, Preventive Maintenance	NHS	\$ 200,000	\$ 62,300	\$ -	\$ 62,300	\$	137,700
437600	SR 10, SR 117 to US 31	INDOT	Marshall	HMA Overlay, Preventive Maintenance	ST STBG	\$ 437,600	\$ 1,287,700		\$ 1,287,700	\$	-
2000775	US 31 over , 1.00 S JCT SR 10	INDOT	Marshall	Small Structure Pipe Lining	NHS	\$ 84,800	\$ 121,560	\$ -	\$ 121,560	\$	-
2000810	SR 331 over ARMEY DITCH, 00.09 S SR 106	INDOT	Marshall	Bridge Deck Overlay	ST STBG	\$ 120,000	\$ 194,600	\$ -	\$ 194,600	\$	-
1700020	Intersection of SR 933 and Cleveland Rd, 4.0mi N of SR 23	INDOT	St. Joseph	Intersect. Improv. W/ Added Turn Lanes	NHPP	\$ 79,792	\$ 12,000	\$ 49,032	\$ 61,032	\$	18,760
1700032	US 20, 1.50 mi W of SR 23	INDOT	St. Joseph	Small Structure Pipe Lining	Bridge	\$ 120,128	\$ 43,100	\$ -	\$ 43,100	\$	77,028
1700039	SR 23, 4.65 mi S of US 31/20	INDOT	St. Joseph	Small Structure Replacement	Bridge	\$ 234,014	\$ 18,500	\$ -	\$ 18,500	\$	215,514
1700709	ADA Curb Ramps Along SR 23 in South Bend	INDOT	St. Joseph	ADA Sidewalk Ramp Construction	NHPP	\$ 299,676	\$ 96,000	\$ 381,490	\$ 477,490	\$	-
1701317	SR 331, 5.48mi S of US 33	INDOT	St. Joseph	Small Structure Pipe Lining	Bridge	\$ 102,730	\$ 87,500	\$ -	\$ 87,500	\$	-
1701330	US 31, At end of interchange	INDOT	St. Joseph	Small Structure Pipe Lining	Bridge	\$ 79,382	\$ 20,600	\$ -	\$ 20,600	\$	-
1701416	US 20, 1.3 mi N of Jct of SR 23	INDOT	St. Joseph	Ditch Relocation	Bridge	\$ 410,359	\$ 92,415	\$ -	\$ 92,415	\$	-
1702612	US 20, 2.35mi E of US 31, US 20/31 EB/WB@SR 2 EB/WB	INDOT	St. Joseph	Bridge Deck Overlay	Bridge	\$ 903,827	\$ 1,076,043	\$ 60,400	\$ 1,136,443	\$	-
1801504	SR23, 0.11mi W of SR 933 (Main St) through SR 933 (Main St) Intersection	INDOT	St. Joseph	Intersect. Improv. W/ Added Turn Lanes	ST STBG	\$ 145,015	\$ 202,433	\$ 73,728	\$ 276,161	\$	-
1900011	SR 933 at St Joseph River, 1.59mi N of SR 23	INDOT	St. Joseph	Bridge Replacement	ST STBG	\$ 1,220,000	\$ 731,775	\$ -	\$ 731,775	\$	488,225
1900017	SR 2, 6.50mi W JCT of US 31	INDOT	St. Joseph	Small Structure Replacement	Bridge	\$ 15,600	\$ 176,610	\$ -	\$ 176,610	\$	-
1900063	SR 23 from 0.46mi N of SR 4 (Potato Creek Bridge) to 0.94mi N of US 20 (Olive St	INDOT	St. Joseph	HMA Overlay Minor Structural	ST STBG	\$ 739,200	\$ 611,775	\$ -	\$ 611,775	\$	127,425
1900177	SR 2 from US 20 to US 20/31	INDOT	St. Joseph	HMA Overlay Minor Structural	NHPP	\$ 12,040,075	\$ 892,880	\$ -	\$ 892,880	\$	11,147,195
1901359	SR 23, 1.58mi S of SR 331 (Main St/Gumwood) to1.58mi S of the MI State Line (Bittersweet)	INDOT	St. Joseph	HMA Overlay, Preventive Maintenance	ST STBG	\$ 400,560	\$ 45,000	\$ 390,640	\$ 435,640	\$	-

DES#	Project Description / Location	Sponsor	County	INDOT Project Category	Fund Type	Federal Programmed	SFY 2021 Obligated	Previous Obligation	ıs	Total Obligation	Unobligated Balance
1901374	US 20, Over Ardmore Trail, 2 RR, 1.08mi W of SR 2 E Jct	INDOT	St. Joseph	Bridge Deck Overlay	Bridge	\$ 57,200	\$ 66,303	\$ 73,300	\$	139,603	\$ -
2000060	US 20 WB over US 20 WB/EB LINCOLN WAY, 01.69 S I-90	INDOT	St. Joseph	Bridge Thin Deck Overlay	Bridge	\$ 34,560	\$ 62,230	\$ -	\$	62,230	\$ -
2000077	US 31 over US 31 NB/SB, 00.55 S I-90	INDOT	St. Joseph	Bridge Thin Deck Overlay	Bridge	\$ 31,680	\$ 53,060	\$ -	\$	53,060	\$ -
2000084	SR 331 NB over GTW RR, 00.83 S I-80 / I-90	INDOT	St. Joseph	Bridge Deck Overlay	Bridge	\$ 160,000	\$ 61,830	\$ -	\$	61,830	\$ 98,170
2000798	US 31 at Adams Road over US 31 NB/SB, 01.48 N I-90	INDOT	St. Joseph	Bridge Deck Overlay	NHS	\$ 51,840	\$ 82,000	\$ -	\$	82,000	\$ -
2001649	US20, US20/US31, and US31, US31 Bypass at Michigan State Line to US20 Bypass at	INDOT	St. Joseph	Interchange Modification	NHS	\$ 640,000	\$ 847,200	\$ -	\$	847,200	\$ -
2100032	SR 23, At the intersection of SR933 (Main St)	INDOT	St. Joseph	Traffic Signals Modernization	ST STBG	\$ 72,000	\$ 7,800	\$ -	\$	7,800	\$ 64,200
2000783	NS RR - S Franklin, W Main, S Elder, S Vernon (Mentone, Mishawaka, South Bend)	INDOT	Various	Safety	Section 130	\$ 1,224,000	\$ -	\$ 1,676,541	. \$	1,676,541	\$ -

Transit Obligated Projects State Fiscal Year 2021

DES#	Project Description / Location	Sponsor	County	Work Type		deral ammed	SFY	2021 Obligated
2002315	South Bend Urbanized Area (Section 5310)	MACOG Transit	Elkhart	Mobility Management	\$	265,055	\$	265,055
	Purchase of Mobile Communications/ Radio System (CARES Act)	MACOG Transit	Elkhart	Transit Communications Equipment	\$	110,000	\$	110,000
	General Development/Comprehensive Planning (CARES Act)	MACOG Transit	Elkhart	Transit Planning	\$	300,000	\$	300,000
	Preventative Maintenance (CARES Act)	MACOG Transit	Elkhart	Transit Preventative Maintenance	\$	350,000	\$	350,000
	Operating Assistance (CARES Act)	MACOG Transit	Elkhart	Transit Operating	\$	759,199	\$	759,199
	Purchase of Dispatch System (CARES Act)	MACOG Transit	Elkhart	Transit Equipment	\$	110,000	\$	110,000
	Buy Replacement >35 FT Bus (CARES Act)	Transpo	St. Joseph County	Transit Purchase Vehicle	\$	2,155,079	\$	2,155,079
	Rehab/Renovate Bus Term (CARES Act)	Transpo	St. Joseph County	Transit Operating	\$	200,000	\$	200,000
	Acquire ADP Software FR (CARES Act)	Transpo	St. Joseph County	Transit Operating	\$	400,000	\$	400,000
	Buy Replacement <35 FT Bus (CARES Act)	Transpo	St. Joseph County	Transit Purchase Vehicle	\$	600,000	\$	600,000
	Preventative Maintenance (CARES Act)	Transpo	St. Joseph County	Transit Preventative Maintenance	\$	500,000	\$	500,000
	ADA Funding (CARES Act)	Transpo	St. Joseph County	Transit Operating	\$	650,000	\$	650,000
	Fixed Route Assistance (CARES Act)	Transpo	St. Joseph County	Transit Operating	\$.	4,000,000	\$	4,000,000
	ADA Funding (AMR Rescue)	Transpo	St. Joseph County	Transit Operating	\$	340,261	\$	340,261
	Fixed Route Assistance (AMR Rescue)	Transpo	St. Joseph County	Transit Operating	\$:	2,000,000	\$	2,000,000
1700653	Buy Associated Cap Main (Section 5307)	Transpo	St. Joseph County	Transit Operating	\$	80,000	\$	80,000

Transit Obligated Projects State Fiscal Year 2021

2001735	Tire Lease (Section 5307)	Transpo	St. Joseph County	Transit Operating	\$ 64,000	\$ 64,000
1700649	Acquire - ADP Harware (Section 5307)	Transpo	St. Joseph County	Transit Operating	\$ 101,496	\$ 101,496
1700650	Acquire - ADP Software (Section 5307)	Transpo	St. Joseph County	Transit Operating	\$ 40,000	\$ 60,000
2001736	Misc Support Equipment (Section 5307)	Transpo	St. Joseph County	Transit Operating	\$ 40,000	\$ 120,000
1700648	Preventative Maintenance (Section 5307)	Transpo	St. Joseph County	Transit Preventative Maintenance	\$ 1,200,000	\$ 2,240,000
1700657	ADA Funding (Section 5307)	Transpo	St. Joseph County	Transit Operating	\$ 178,504	\$ 338,504
2001738	Employee Education/Training (Section 5307)	Transpo	St. Joseph County	Transit Operating	\$ 16,000	\$ 16,000
1700658	Fixed Route Asst (Section 5307)	Transpo	St. Joseph County	Transit Operating	\$ 1,004,226	\$ 2,284,226
1700661	Buy Associated Cap Main (Section 5307)	Transpo	St. Joseph County	Transit Operating	\$ 100,000	\$ 100,000
MAC-21-002	Tire Lease (Section 5307)	Transpo	St. Joseph County	Transit Operating	\$ 200,000	\$ 200,000
1700660	Acquire ADP Software (Section 5307)	Transpo	St. Joseph County	Transit Operating	\$ 20,000	\$ 20,000
MAC-21-003	Misc Support Equipment (Section 5307)	Transpo	St. Joseph County	Transit Operating	\$ 80,000	\$ 80,000
2001740	Communication Equipment (Section 5307)	Transpo	St. Joseph County	Transit Communications Equipment	\$ 329,271	\$ 329,271
1700659	Preventative Maintenance (Section 5307)	Transpo	St. Joseph County	Preventative Maintenance	\$ 1,040,000	\$ 1,040,000
1700664	ADA Funding (Section 5307)	Transpo	St. Joseph County	Transit Operating	\$ 160,000	\$ 160,000
1700665	Fixed Route Asst (Section 5307)	Transpo	St. Joseph County	Transit Operating	\$ 1,280,000	\$ 1,280,000

Transit Obligated Projects State Fiscal Year 2021

2001739	Buy Replacement <35 FT Bus (Section 5339)	Transpo	St. Joseph County	Transit Purchase Vehicle	\$ 65,882	\$ 65,882
1901342	Rehab/Renovate Facilities (Section 5339)	Transpo	St. Joseph County	Transit Operating	\$ 217,564	\$ 217,564
MAC-21-001	Rehab/Renovate Passenger Facility (Section 5339)	Transpo	St. Joseph County	Transit Operating	\$ 261,713	\$ 261,713
	Mat & Equipment Pur, Sale, Lease (5312)	Transpo	St. Joseph County	Transit Operating	\$ 91,200	\$ 91,200
	Services Operations (Section 5312)	Transpo	St. Joseph County	Transit Operating	\$ 17,812	\$ 17,812

*COVID-19 related emergency assistance and relief funding, which includes funding from the Coronavirus Aid, Relief, and Economic Security (CARES) Act, Coronavirus Response and Relief Supplemental Appropriations Act of 2021 (CRRSAA) and American Rescue Plan Act of 2021 (ARP) requires no STIP or TIP programming of federal funding amounts if there are no substantial functional, location, or capacity changes to the work plan that was previously listed in the TIP or STIP.

*For Federal Transit Administration (FTA) projects, obligation occurs when the FTA grant is awarded. All unobligated balances for these projects are zero.

DE	# Project Description / Location	Sponsor	County	Project Type	Funding Type	Federal Programmed	Previously Obligated (Prior to SFY 2020)	SFY 2021 Obligated	Total Obligation	Unobligated Balance
2001	101 Partners for Clean Air Program	MPO - South Bend / Elkhart	St Joesph / Elkhart	UPWP	CMAQ	\$ 100,000	\$ -	\$ 100,000 \$	100,000	\$ -

